STORM WATER PROGRAM MANAGEMENT PLAN (SPMP) ANNUAL SUMMARY REPORT PERMIT YEAR 1 (JUNE 2008 – JUNE 2009)

prepared for

Maine Turnpike Authority

2360 Congress Street Portland, Maine



prepared by

GZA GeoEnvironmental, Inc. 4 Free Street Portland, Maine 04101



File No. 09.0025500.21 Task 1 September 2009

Maine Gurnpike Authority

430 RIVERSIDE STREET PORTLAND, MAINE 04103

GERARD P. CONLEY, SR., PORTLAND, CHAIRMAN LUCIEN B. GOSSELIN, LEWISTON, VICE CHAIRMAN DOUGLAS A. VOLK, PORTLAND, MEMBER RICHARD E. VALENTINO, SACO, MEMBER THOMAS B. FEDERLE, ESQ., MANCHESTER, MEMBER DIANE M. DOYLE, SACO, MEMBER GREGORY G. NADEAU, LEWISTON, MEMBER EX-OFFICIO PAUL E. VIOLETTE EXECUTIVE DIRECTOR NEIL R. LIBBY DEPUTY EXECUTIVE DIRECTOR CHIEF FINANCIAL OFFICER PETER S. MERFELD, P.E. CHIEF OPERATIONS OFFICER

VIA EMAIL

September 15, 2009

Mr. David Ladd Stormwater Phase II Coordinator Bureau of Land and Water Quality Maine Department of Environmental Protection 17 State House Station Augusta, Maine 04333-0017

SUBJECT:Maine Turnpike Authority (MTA)
Stormwater Program Management Plan (SPMP)
Maine DEP Permit # MER043001
Annual Report for Permit Year 1 (June 2008 through June 2009)

Dear Mr. Ladd:

On behalf of MTA, I am pleased to submit this Annual Summary Report for Permit Year 1, which satisfies the requirements in Part IV(J) of the MPDES General Permit for Stormwater Discharges from Maine Department of Transportation (MaineDOT) and MTA Municipal Separate Storm Sewer Systems (MS4s).

This Annual Summary Report describes MTA's program of Best Management Practices (BMPs) accomplished and status of Measurable Goals (MGs) for each of the six Minimum Control Measures (MCMs) for Permit Year 1, which were originally presented in MTA's SPMP (dated December 2008). In short, MTA has successfully met the Permit Year 1 requirements as outlined in the SPMP.

A current copy of the SPMP is not included in this report, as it was submitted to the DEP in December 2008. The Plan remains unchanged and is still current and applicable.

BACKGROUND

In accordance with Part IV(A) of the MPDES MS4 General Permit, MTA's SPMP was developed for the purpose of establishing, implementing and enforcing a stormwater management program to reduce the discharge of pollutants from MTA's roadways, drainage areas and facilities within UAs to the maximum extent practicable to protect water quality, and to satisfy the appropriate water quality requirements of the Clean Water Act (CWA). MTA's SPMP and accompanying Notice of Intent (NOI), which were submitted to the Maine DEP in December 2008, outline the program of BMPs and MGs that MTA has incorporated to meet the requirements of the following six MCMs:



TELEPHONE (207) 871-7771

TURNPIKE TRAVEL CONDITIONS 1-800-675-7453 www.maineturnpike.com FACSIMILE (207) 871-7739



- 1. Public education and outreach on stormwater impacts;
- 2. Public Involvement and Participation;
- 3. Illicit Discharge Detection and Elimination (IDDE);
- 4. Construction site stormwater runoff control;
- 5. Post-construction stormwater management in new development and redevelopment; and
- 6. Pollution prevention/good housekeeping for community/facility operations.

For each of the MCMs, MGs have been established to evaluate the designated BMPs. These MGs have been assigned an implementation schedule and/or milestones for implementation of applicable BMPs. Additionally, specific MTA personnel are delegated the responsibility for implementing each BMP. The work plan/implementation schedule, which summarizes the MCMs, MGs, applicable BMPs and the designated responsible party's name and job title as found in the SPMP, has been updated to include a summary of achievements and completed goals for Permit Year 1. This summary is included as **Table 1** of this report.

The following sections present a summary of achievements and completed goals for the first year of implementation (Permit Year 1) and evaluation of the SPMP requirements.

SUMMARY OF SPMP PERMIT YEAR 1 ACHIEVEMENTS & COMPLETED GOALS

In accordance with the MPDES General Permit Part IV(J), this Annual Summary Report presents a summary of significant goals achieved during the first year (July 2008 through June 2009) of implementation of the MTA's SPMP including an evaluation of BMPs and MGs established for the 6 MCMs discussed above. Specifically, Part IV(J) of the permit requires the following annual documentation relative to the SPMP:

MPDES Part IV(J)(1) -- *By September 15, 2009, and annually thereafter by September 15, the permittee shall submit a report for the Department's review and approval*...*The report must include the following:*

a. The current copy of the Plan (including a detailed implementation schedule), status of compliance with permit conditions, an assessment of the appropriateness of identified BMPs and progress towards achieving identified measurable goals for each of the MCMs.

The SPMP has not been modified or updated since its submittal to the Maine DEP on December 19, 2008. Therefore, a current copy of the SPMP is not included with this Annual Summary Report. All of the MCMs, MGs, and BMPs are summarized in the work plan/implementation schedule presented in **Table 1** of this report.

b. Results of information collected and analyzed, including monitoring data, if any, during the reporting period.

No water quality monitoring data, including field screening or laboratory analysis, was conducted during this reporting period (Permit Year 1). However, data relative to each BMP and MG are summarized in the section for each specific MCM. For example, the process and impact indicators evaluated for MCM 1 are included on the next page; the number and type of inspections conducted as part of the Illicit Discharge Detection and Evaluation (IDDE) program are included with the summary for MCM 3.

c. A summary of the stormwater activities the permittee intends to undertake pursuant to its Plan during the next reporting cycle.

No changes to the SPMP implementation schedule or measurable goals have been proposed or are anticipated for Permit Year 2. Please refer to **Table 1** copied directly from the SPMP for a listing of proposed goals for Permit Year 2.

d. A change in identified measurable goals that apply to the program elements.

No changes to the SPMP implementation schedule or measurable goals were made during Permit Year 1 or anticipated at this time for Permit Year 2.

e. A summary describing the activities, progress, and accomplishments for each of the MCM #1 through #6 (including such items as status of education and outreach efforts, public involvement activities, stormwater mapping efforts, dry weather inspections, detected illicit discharges, detected illicit connections, illicit discharges that were illuminated, construction site inspections, number and nature of enforcement actions, post construction BMP status and inspections, and the status of the permittee's good housekeeping/pollution prevention program).

A summary of achievements and completed goals for Permit Year 1 is shown on attached **Table 1** (Summary of SPMP Implementation Schedule & Completed Goals for Permit Year 1) and the primary or key results are also summarized for each MCM in the subsections below. Additional supporting documentation is also provided in **Attachments A through E**.

<u>MCM 1 – Public Education & Outreach on Stormwater Impacts</u>: As shown on Table 1 and Attachment A, a revised SPMP training program was performed for MTA Maintenance personnel and Engineering inspectors. The stormwater training program, which is combined with SPCC topics, was performed in May and June 2009 by regulatory specialists from GZA GeoEnvironmental, Inc. (GZA) and MTA alike. The training was attended by approximately 111 MTA employees¹. Prior to conducting training, the combined SPCC/Stormwater training curriculum was updated circa April 2009 to reflect the following:

- Revisions to the new MPDES MS4 Permit, including information regarding MTA's two designated highest priority watersheds and other urban impaired stream watersheds; and
- Requirements associated with erosion prevention and sedimentation control, including construction and post-construction BMPs, operation and maintenance (O&M), and inspections.

Also as part of MCM 1, MTA has drafted an Awareness Plan and BMP Adoption Plan. Both of these Plans were provided as handouts during training and discussed to ensure that all MTA employees are aware of the three goals of this MCM:

¹ Please note that in years past MTA has generally provided training for approximately 120 to 130 employees in the Maintenance Departments. These training sessions are generally conducted throughout the month of May and include the seasonal employees. This year, seasonal employees were not working during the month of May thus not able to attend training.

- 1. To raise awareness that polluted stormwater runoff is the most significant source of water quality problems in Maine's waters;
- 2. To motivate people to use the BMPs which reduce polluted stormwater runoff; and
- 3. To reduce polluted stormwater runoff as a result of increase awareness and utilization of BMPs.

The training sessions described above, which included in-class test/examination and workshop session, provided an opportunity to assess process and impact indicators associated with the Stormwater Awareness and BMP Adoption Plans drafted by MTA. The following summary of process and impact indicators has been prepared based on information collected during training sessions for MTA employees in attendance².

Process indicators:

- Number of 3-hour training sessions conducted: 8 (one at each MTA maintenance facility)
- Number of MTA employees attended: 111 (including maintenance and engineering staff)

Impact indicators:

- Average test score for the SPCC/stormwater training sessions: 92%
- Percentage of MTA employees able to identify the goals of the Stormwater Awareness and BMP Adoption Plans: **91%** (**101 out of 111 attendees**)
- Percentage of MTA employees able to identify (and differentiate between) a structural and non-structural BMP: 87.5% (97 out of 111 attendees)
- Percentage of MTA employees who demonstrated applied knowledge of BMP-specific information (i.e., silt fence must be installed prior to disturbing land, hay mulch must be placed at the end of each day, etc.): 82% (91 out of 111 attendees)
- Percentage of MTA employees able to identify sources of stormwater pollution: 96% (107 out of 111 attendees)

In an effort to continue education and outreach efforts from the previous 5-year permit cycle, MTA offers the following accomplished MGs:

- MTA, its counsel or its consultant(s), have attended and participated in multiple public meetings, seminars, and conferences as shown in **Attachment B**, including at least ten (10) Interlocal Stormwater Working Group (ISWG) meetings.
- MTA also participated in several additional stormwater-related efforts including: (1) attending Watershed Management Plan Meetings for Hart Brook and Long Creek; (2) contributing to DEP's "Think Blue Maine" campaign; and (3) continuing a link from MTA's environmental website to the Cumberland County Soil and Water Conservation District's yardscape program.

 $^{^2}$ These plans (e.g., Stormwater Awareness and BMP Adoption Plans) will also be provided to MTA contractors at pre-construction meetings. Although there is no data at this time relative to process and impact indicators for contractors, MTA anticipates collecting the necessary data in the future.

• MTA also continues to maintain a file of training certificates from contractors to ensure that the delegated OSRP on MTA contracted projects is adequately trained and knowledgeable in ESC from DEP's NPS Training Program.

<u>MCM 2 – Public Involvement & Participation</u>: The MTA's public notice policy and scheduled public meetings during Permit Year 1 complied with the Maine Freedom of Access Act (FOAA), including a public MTA Board Meeting on December 16, 2008 where time was allotted for environmental topics and stormwater management was highlighted. MTA continues to maintain close communication with MS4 communities' and their respective Stormwater Coordinators, primarily through participation in the Greater Portland ISWG. Additionally, during Permit Year 1 MTA has continued to be closely involved with the evolving management requirements of UIS watersheds, in particular Hart Brook (within UA in Lewiston) and Long Creek (outside UA in South Portland). As previously mentioned in MCM 1, MTA also contributed to DEP's "Think Blue Maine" campaign during Permit Year 1.

<u>MCM 3 – Illicit Discharge Detection & Elimination (IDDE):</u> The Urbanized Area (UA) within MTA's ROW were mapped during the previous MPDES Permit cycle using 2000 Census Bureau data. Therefore, in Permit Year 1, the previously developed MS4 map inventory was maintained and no upgrades appear necessary to account for additional UA resulting from the change in 1990 to 2000 UA delineation data. Furthermore, when MTA's MS4 maps were developed along with the accompanying database as part of the previous 5-year MS4 permit cycle, MTA collected the specific information being requested by DEP (i.e., assign unique identifier, type/size/materials of each conveyance, proximate surface waterbody, etc.) to supplement the MS4 maps and database.

In Permit Year 1 and currently, MTA continues to track outfall inspections and catch basin cleanouts using a customized database to streamline mapping and document inspections. The field data tracking forms were updated to facilitate data collection during inspections and cleanouts; a copy of the revised data sheets are provided in **Attachment C**. Priority during Permit Year 1 was given to conducting dry weather inspections of outfalls that discharge to the two highest priority watersheds (Hart Brook and Goosefare Brook).

- As part of MTA's IDDE effort, MTA inspected 319 catch basins and 235 outfalls within UA;
- MTA expanded this effort and documented inspections of catch basins and outfalls outside of UA, specifically within the Long Creek watershed in South Portland. This non-UA effort in South Portland adds another 50 catch basins and 30 outfalls to the conveyances inspected by MTA; thus totaling 369 catch basins and 265 outfalls documented as part of MTA's IDDE effort in Permit Year 1; and
- Sediments were removed from catch basins with priority given to (1) those located within UIS watersheds, specifically Hart Brook and Goosefare Brook; and (2) those located within the median of MTA's ROW, as sediments tend to accumulate more rapidly in these conveyances. As noted in **Table 1**, sediments were disposed of in accordance with an existing Memorandum of Understanding with DEP.

MTA also continues to review and revise the IDDE notification forms and associated procedures and incorporate into the annual training to ensure that illicit discharges are detected and properly eliminated; however, no illicit discharges were detected during Permit Year 1 in open ditch systems, in UIS watersheds or in other areas throughout MTA's ROW. MTA employees are trained to identify and document illicit discharges, as well as allowable non-stormwater discharges including air conditioner condensate from toll plazas within UAs along MTA's ROW. Additionally, MTA's Spill Report Form was updated during Permit Year 1 to include illicit discharge detection information thus providing an additional trigger for MTA's IDDE

notification procedures. MTA's IDDE SOP, which was developed during the previous permit cycle, was reviewed to include the current MPDES permit requirements; updates to the IDDE SOP are anticipated to be finalized in Permit Year 2.

<u>MCM 4 Construction Site Stormwater Runoff Controls</u>: In 2007, when MTA and MaineDOT worked with DEP to update the Memorandum of Agreement (MOA) due to the recent revisions to Chapter 500 Stormwater Management Law, MTA had already implemented many MS4 elements to control stormwater runoff from construction sites (i.e., require contractors' OSRP to be trained by DEP's Non-Point Source (NPS) program and provide appropriate certification; inspect and document BMPs for construction performed by MTA employees; etc.).

Since then, MTA continues to implement MS4 elements in addition to the requirements associated with the updates to Chapter 500 and the MOA throughout MTA ROW regardless of the one acre threshold thus often exceeding the requirements of this MS4 permit. For example, most of the construction BMPs (structural and non-structural), which are reported to the DEP in the annual MOA report³, are implemented throughout MTA's ROW (including but not limited to UA) and apply to all linear projects undertaken by MTA (including those less than one acre in disturbed area).

MTA continues to rely on binding contract language to ensure that contractors comply with the constructionrelated BMPs/requirements of (1) Chapter 500; (2) applicable portions of the MOA; and (3) the MS4 permit. MTA employees are trained extensively on construction site stormwater runoff controls and are required to submit daily inspections for review when performing construction that disturbs land (even less than one acre). MTA will continue to enforce and evaluate this program in Permit Year 2.

<u>MCM 5 Post-construction Stormwater Management in New Development and Redevelopment:</u> Similar to MCM 4, when MTA and MaineDOT worked with DEP in 2007 to update the MOA due to the recent revisions to Chapter 500 Stormwater Management Law, MTA had already implemented MS4 elements related to post-construction stormwater management for new development and redevelopment (i.e., training employees on long term O&M practices, etc.).

Like MCM 4, MTA continues to implement MS4 elements in addition to the requirements associated with the updates to Chapter 500 and the MOA throughout MTA ROW regardless of whether or not there is a direct discharge to the waters of the State. Relative to Permit Year 1, MTA offers the following:

- No development and/or redevelopment projects were identified within UA in Permit Year 1 with "direct discharges to the waters of the State other than groundwater" thus no projects were located within MTA's two highest priority watersheds; and
- MTA's newly constructed Administration/Headquarters Building was constructed outside UA; however, a copy of the O&M schedule to ensure long term maintenance of the structural and non-structural BMPs has been included as **Attachment D**.

MTA continues to train employees to identify appropriate strategies that include both structural and nonstructural BMPs and will continue to implement an O&M schedule for new development, specifically newly installed structural BMPs within UA. MTA will continue to implement and evaluate this program in Permit Year 2.

³ MTA's Annual MOA Report was submitted to DEP in June 2009.

<u>MCM 6 – Pollution Prevention (P2) & Good Housekeeping for Community/Facility Operations:</u> As discussed under MCM 1, MTA employees continued to be trained in stormwater pollution prevention and erosion and sediment control practices. MTA's training program also incorporates construction and post-construction inspection and O&M requirements, including a newly developed BMP O&M schedule. A copy of the O&M schedule for the new MTA Headquarters Building is included as **Attachment D** to this annual report.

Consistent with previous years, street sweeping was conducted within all UA during Permit Year 1; however, priority was given to sweeping within UIS watersheds (Hart Brook and Goosefare Brook) as soon as possible after snow melt during Permit Year 1. Sweeping is conducted at least once each year on linear areas and multiple times each year in peripheral areas, such as interchanges, toll plazas, park-and-ride lots and other facilities.

As mentioned in MCM 3 and consistent with previous years, MTA continues to operate its annual catch basin cleanout and outfall inspection program. In conjunction with the dry weather inspections conducted by MTA highway maintenance and engineering personnel, HNTB continues to perform annual inspections of MTA's infrastructure, including large stormwater conveyances. Both of these inspection programs identify potential repairs and/or upgrades to be made to conveyances within UA, as well as throughout the remainder of MTA's ROW.

Many continued efforts, as well as new MGs accomplished in Permit Year 1, help MTA to meet the objectives of MCM 6, including (but not limited to) the following:

(1) Spill Prevention, Control and Countermeasures (SPCC) Plans with integrated Stormwater Pollution Prevention Measures for all MTA Highway/Equipment Maintenance Garages that address the proper use, storage and disposal of petroleum products, as well as non-petroleum products and other hazardous materials;

(2) To supplement spill response and prevention measures in the facility-specific SPCC Plans, MTA has developed and implemented a Mobile SPCC Plan for all MTA ROW, and specifically addresses more stringent practices within UA;

(3) The integrated stormwater pollution prevention measures incorporated in these SPCC and Pollution Prevention Plans address vehicle and equipment storage practices, maintenance and refueling;

(4) Post-construction requirements for newly installed structural BMPs include an O&M schedule for mowing and inspections in accordance with applicable Chapter 500 requirements, were developed during Permit Year 1;

(5) Construction and post-construction inspection requirements have been implemented for all projects (even those less than 1 acre) in accordance with the Chapter 500 MOA; and

(6) MTA maintains an existing road-killed wildlife policy.

RESPONSE TO DEP COMMENTS FROM PERMIT YEAR 5 ANNUAL REPORT

As part of the DEP's review of MTA's Permit Year 5 MS4 Annual Report, the DEP provided comments in a letter dated June 30, 2009, in which there were a number of questions or comments that required responses from MTA. In the letter that has been included as **Attachment E**, DEP suggested that MTA address the

questions in this Permit Year 1 Annual Report. DEPs questions and/or comments are in *italicized font* below; MTA's answers and/or responses are provided in standard font.

DEP Comment on Page 1, Second Paragraph – Note: In the future please submit your annual reports in electronic format only to reduce the amount of paper used.

As requested, MTA has provided this annual report to DEP in electronic format only.

BMP 3b. Dry Weather Inspections: This is a key BMP for the success of this MCM; your report supplies an excellent data sheet but no data as to inspections conducted. Am I missing something? How many dry weather inspections did MTA conduct during PY five? I believe that MTA has developed and implemented a good employee training program and is well prepared to deal with spills, and has also developed a procedure for reporting illicit non-stormwater discharges to DEP. The structure for this MCM appears strong, but your annual report needs to contain the number and types (outfall, catch basin) of inspections.

As part of MTA's IDDE program, all catch basins and outfalls (discharge pipes for catch basins) within UA are inspected each Permit Year. The data sheets provided in the last annual report are completed in the field and the field data are then subsequently entered into MTA's stormwater database thus tracking all inspections conducted, any observations noted (i.e., potential illicit discharges, authorized non-stormwater discharges, etc.) and potential follow up work required (i.e., repairs, maintenance, etc.). During Permit Year 5, the number of catch basins and outfalls inspected within UA were approximately 319 and 235, respectively.

The DEP requested that MTA's annual report should include "the number and type (outfall, catch basin) of inspections." Please note that this annual report for Permit Year 1 has been updated to include this requested specific information. The number of inspections (catch basins and outfalls) remains the same for Permit Year 1 since MTA continued to document inspection of these features within UA; however, MTA also documented inspections of catch basins and outfalls in South Portland (within the Long Creek watershed) as part of this IDDE program.

BMP 6c. Street Sweeping: This should be listed as a BMP specifically under MCM 6. I did see in Appendix F that MTA implemented a sweeping program for its paved surfaces-well done.

In addition to MCM 6 of the MS4 report, street sweeping operations are reported under the Annual MOA Report and generally includes the linear traffic corridor as well as peripheral areas such as interchanges, park and rides, etc. For example, in the 2008 Annual MOA Report, approximately 335 linear miles were swept and 165 additional ancillary facilities were swept. In general, the linear traffic corridor is swept at least once each year with preference given in the spring time after snow melt and also to areas within UIS watersheds; peripheral areas/facilities are often swept multiple times each season.

Maine DEP MS4 Annual Report – Year 1

Priority of catch basin cleaning is given to catch basins located in the median of the linear corridor because this is an area where sediments accumulate the fastest. Since the new MS4 permit and accompanying SPMP was developed last year, a prioritized schedule was developed with priority also given to catch basins located within UA.

If you have any questions concerning this Annual Summary Report of MTA's MS4 SPMP, please do not hesitate to call me at (207) 871-7771, ext. 359.

Respectfully,

M. Branscom

John M. Branscom Environmental Services Coordinator for Maine Turnpike Authority

cc:

Cecile Thompson, MTA Peter Merfeld, MTA Robyn Saunders, GZA GeoEnvironmental, Inc.

ATTACHMENTS:

Table 1 - SPMP Implementation Schedule for Permit Year 1

- Attachment A Training Documents
- Attachment B Logs of Public Meetings and other Events
- Attachment C Updated Field Sheets
- Attachment D O&M Schedule for MTA Administration Building
- Attachment E DEP Letter (June 2009)



TABLE 1

TABLE 1 STORMWATER PROGRAM MANAGEMENT PLAN (SPMP) IMPLEMENTATION SCHEDULE

Maine Turnpike Authority

MINIMUM CONTROL MEASURE #1 (MCM 1)

MPDES Permit Part IV(H) 1. Public education and outreach. The three goals of this minimum control measure are: 1. to raise awareness that polluted stormwater runoff is the most significant source of water quality problems in Maine's waters; 2. to motivate people to use Best Management Practices (BMPs) which reduce polluted stormwater runoff; and 3. to reduce polluted stormwater runoff as a result of increased awareness and utilization of BMPs. The permittee shall document changes in awareness and BMP adoption (behavior change) in target audiences.

MCM REQUIREMENT	BEST MANAGEMENT PRACTICES (BMPs)	METHODOLOGY/PURPOSE	MEASURAE	BLE GOALS	ACHIEVEMENTS AND COMPLETED GOALS	DOCUMENTATION	RESPONSIBLE
a (i) Raise Awareness (Goal 1); Beginning July 1, 2008, each permittee shall continue raising awareness of stormwater issues amongst employees and contractors.	Develop an Awareness Plan to raise awareness of stormwater issues amongst employees and contractors	The Awareness Plan's will raise awareness of polluted stormwater runoff issues and will provide for assessment of process and impact indicators.	Year 1: Year 2:	for employees and contractors	Drafted an Awareness Plan for MTA employees and contractors	Maintain a copy of the Plan and associated documents (i.e., updated training, etc.)	Environmental Serv Coord'r and/or Des Consultant
(1) Each permittee shall establish	Urban Impaired Stream (UIS) Strategy:			with Awareness Plan for employees and contractors			
measurable goals. Progress on these goals must be reported annually for process indicators and in years 1 (background), 3 & 5 for impact indicators.	The Awareness Plan will place emphasis on raising awareness within MTA's two designated highest priority UIS watersheds (e.g., Hart Brook and Goosefare Brook).		Years 3-5:	and implementation schedule in Awareness Plan			
(2) Each permittee shall include a review in its fifth year Annual Report. The review must include an analysis of the process indicators and impact indicators.		Process indicators relate to the execution of the program (e.g., percent or number of employees attending training, additional information provided at a facility or job site).	Year 1:	Assess process indicators as part of the Annual Report	A total of 111 MTA employees attended one of eight stormwater training sessions (each 3-hour sessions) conducted at each of the MTA highway maintenance facilities. The Awareness Plan was provided to MTA employees and reviewed during each training session. Each employee was tested on stormwater awareness topics (e.g.,	Maintain training documentation to assess process indicators, which include (but are not limited to) the following: * training schedules, * sign-in/attendance rosters, * test/evaluations, and * other materials (e.g., database)	
			Year 2-5:		goals of Plan/MCM, sources of pollutants, etc.).		
		Impact indicators relate to the achievement of the goals and objectives of the program (e.g., changing behavior as a result of training/information).	Year 1:	part of the Annual Report Assess impact indicators as part of the Annual Report	The average test score for each of the 8 stormwater training sessions was 90% or higher (overall average: 92%). Please refer to the text of the annual progress report for an assessment of additional impact indicators	Conduct an evaluation (i.e., exam, pop-quiz, etc.) following training to measure awareness of stormwater pollution, BMPs and/or runoff issues	
			Year 3 & 5:	Assess impact indicators as part of the Annual Report			
a (ii) Target BMP Adoption (Goal 2): Beginning July 1, 2008, each permittee shall continue outreach efforts from the previous permit cycle	Develop a BMP Adoption Plan for employees and contractors to minimize stormwater pollution	Identify target BMPs to be utilized by employees nd contractors that minimize stormwater pollution	Year 1:	Identify target BMPs to be utilized by employees and contractors	Drafted a BMP Adoption Plan for MTA employees and contractors	Maintain compliance with Chapter 500 standards, MOA requirements and/or MaineDOT BMP Manual for MTA projects constructed and maintained	
while encouraging employees and contractors to utilize BMPs that minimize stormwater pollution.	Urban Impaired Stream (UIS) Strategy: The BMP Adoption Plan will place emphasis on utilizing target BMPs within MTA's two designated highest priority		Year 2-5:	Implement BMPs and continue to identify additional BMPs that minimize stormwater pollution			
(1) Each permittee shall establish measurable goals. Progress on these goals must be reported annually for process indicators and in years 1	UIS watersheds (e.g., Hart Brook and Goosefare Brook).	Process indicators relate to the execution of the program	Year 1:	Assess process indicators as part of the Annual Report	A total of 111 MTA employees attended one of eight stormwater training sessions (each 3-hour sessions) conducted at each of the MTA highway maintenance facilities.	Conduct inspections of work sites to provide a baseline for future assessment of process indicators	
(background), 3 & 5 for impact indicators. (2) Each permittee shall include a review in its fifth year Annual Report. The review must include an analysis of the process indicators and impact indicators.					The BMP Adoption Plan was provided to MTA employees and reviewed during each training session.		
					Each employee was tested on BMP-specific topics (e.g., structural versus non-structural, applicability, etc.).		
			Year 2-5:	Assess process indicators as part of the Annual Report			
		Impact indicators relate to the achievement of the goals and objectives of the program	Year 1:	Assess impact indicators as part of the Annual Report	Please refer to the text of the annual progress report for an assessment of impact indicators	Maintain copies of training records, inspection logs for construction, maintenance activity records and/or other documents referenced in BMP Adoption	Ļ
			Year 3 & 5:	Assess impact indicators as part of the Annual Report		Plan to demonstrate achievement of goals and program objectives.	F

TABLE 1 STORMWATER PROGRAM MANAGEMENT PLAN (SPMP) IMPLEMENTATION SCHEDULE Maine Turnpike Authority

MINIMUM CONTROL MEASURE #1 (MCM 1) - continued

MPDES Permit Part IV(H) 1. Public education and outreach. The three goals of this minimum control measure are: 1. to raise awareness that polluted stormwater runoff is the most significant source of water quality problems in Maine's waters; 2. to motivate people to use Best Management Practices (BMPs) which reduce polluted stormwater runoff; and 3. to reduce polluted stormwater runoff as a result of increased awareness and utilization of BMPs. The permittee shall document changes in awareness and BMP adoption (behavior change) in target audiences.

MCM REQUIREMENT	BEST MANAGEMENT PRACTICES (BMPs)	S METHODOLOGY/PURPOSE	MEASURA	BLE GOALS	ACHIEVEMENTS AND COMPLETED GOALS	DOCUMENTATION	RESPONSIBLE PARTY
 a(iii) Compliance with this MCM will be based upon: (1) Continued existing education and outreach efforts (existing efforts from pervious 5-year Plan are indicated in blue text); (2) Reported process and impact indicators; and (3) Completed annual reports and a 5- year analysis of the plans. 	reduction in stormwater runoff for MTA employees	n Ensure MTA employees are educated and appropriately trained	Year 1	Continue Stormwater Training Program for MTA staff	A total of 111 MTA employees were trained as part of MTA's stormwater training program, which was continued and revised to include (but not limited to): * Erosion prevention and sedimentation control, including construction and post-construction BMPs, O&M and inspection requirements; and * Information on priority UIS watersheds (e.g., Hart Brook, Goosefare Brook), as well as Long Creek (a non-UA watershed)	Maintain stormwater training schedule, rosters, quizzes, etc.	Environmental Services Coord'r and/or Public (Government and Community) Relations Office
			Year 2-5	Continue Stormwater Training Program for MTA staff		-	
Urban Impaired Stream (UIS) Strategy: Information regarding MTA's two designated highest priority UIS watersheds will be incorporated into the existing education and outreach efforts continued from previous MS4 permit cycle	b. Require contractors to maintain an on-site responsible party (OSRP) who is traing in erosion and sediment control	Ensure that OSRP has the authority to promptly remedy any deficient controls	Year 1	Continue to obtain Erosion and Sedimentation Control (ESC) certification from contractors' OSRP	MTA continues to requireContractors to submit training documentation for ESC certification during preconstruction meetings. Standard contract documents remain in place stipulating that a qualified OSRP is on-site and authorized to remedy ESCs appropriately.	Maintain ESC certification documents from contractors	
			Year 2-5	Continue to obtain ESC certification from contractors' OSRP			
	c. Continue to coordinate with local groups as appropriate	Ensure that MTA continues to coordinate with the public, municipalities, MaineDOT, ISWG, etc. regarding stormwater information	Year 1	Address stormwater topics at meetings and on MTA website	MTA continues to coordinate with others on important stormwater issues (including MTA's two priority UIS watersheds) by: (1) participating in the Greater Portland ISWG; (2) attending Watershed Management Planning meetings for UIS watersheds (i.e., Long Creek, Hart Brook, etc.); (3) contributing to the DEP's "Think Blue" campaign; (4) including information on stormwater in newsletters, internal and public meetings, etc.; and (5) maintaining an environmental link on the MTA website, including a link to the CCSWCD yardscape program.	Maintain log of meetings and update of website	
			Year 2-5	Address stormwater topics at meetings and on MTA website		-	

TABLE 1 STORMWATER PROGRAM MANAGEMENT PLAN (SPMP) IMPLEMENTATION SCHEDULE Maine Turnpike Authority

MINIMUM CONTROL MEASURE #2 (MCM 2)

MPDES Permit Part IV(H) 2. Public involvement and participation. The goal of this minimum control measure is to involve the permittee's community including various departments, bureaus or facilities, and when applicable involve regulated small MS4 communities in both the planning and implementation process of improving water quality and reducing quantity via the stormwater program. An active and involved participation process is crucial to the success of a stormwater management program because it allows for broader support, addition expertise and a conduit to other programs.

MCM REQUIREMENT	BEST MANAGEMENT PRACTICES (BMPs)	METHODOLOGY/PURPOSE	MEASURABLE GOALS		ACHIEVEMENTS AND COMPLETED GOALS	DOCUMENTATION	RESPONSIBLE PARTY
a(i) Public notice requirements. The permittee shall comply with applicable state and local Pulic NoticeEnsure that appropriate public notice requirements are met when public 	Year 1:	Continue to ensure all public meetings that address stormwater meet FOAA requirements	 Public notices continue to be executed in accordance with FOAA requirements. A list of meetings, including a MTA Board Meeting on December 16, 2008 that was open to the public and included many stormwater topics, is presented as Attachment B to this annual report. 	Maintain written public notice policy that complies with FOAA requirements, public notice announcements and a log of applicable meetings	Environmental Services Coord'r and/or Public (Government and Community) Relations Office		
seq. ("FOAA") when the permittee involves stakeholders in the mplementation of this general permit. The permittee shall document the meetings and attendance through the annual report as a way of mesuring this goal.		permittee shall document the meetings and attendance through the annual report as a way of measuring this goal.	Year 2-5:	Continue to ensure all public meetings that address stormwater meet FOAA requirements			
a(ii) Coordinate with regulated communities. The permittee shall coordinate efforts by providing information on planned activities to	Coordinate with host MS4 communities, as well as MaineDOT, by sharing information on planned activities	Contact each host MS4 community to identify the respective stormwater coordinator	Year 1:	Compile list of Stormwater Coordinators for host MS4 communities	A list of Stormwater Coordinators for host MS4 communities was developed based on participation in ISWG meetings and watershed management planning efforts attended by MTA.	Maintain list of Stormwater Coordinators for each host MS4 community	-
Regulated Small MS4 municipal stormwater coordinators. The permittee shall develop a strategy to ensure involvement. mutual			Year 2-5:	Communicate with host MS4 communities via the designated Stormwater Coordinator			
cooperation and coordination with the Regulated Small MS4 municipalities, and report on such efforts annually pursuant to Part IV(J) on joint efforts, meetings attended, projects and coordination.	ion and coordination with the d Small MS4 municipalities, rt on such efforts annually to Part IV(J) on joint efforts, attended, projects and	Year 1:	Develop strategy for coordinating with host MS4s and document subsequent coordination	MTA continues to be closely involved with respect to evolving stormwater management requirements of UIS, in particular Hart Brook within UA (but also Long Creek, outside UA). Additionally, MTA participated in the DEP's "Think Blue" media campaign.	Summarize coordination in each annual report		
			Years 2-5:	Develop strategy for coordinating with host MS4s and document subsequent coordination			

TABLE 1 STORMWATER PROGRAM MANAGEMENT PLAN (SPMP) IMPLEMENTATION SCHEDULE Maine Turnpike Authority

MINIMUM CONTROL MEASURE #3 (MCM 3)

MPDES Permit Part IV(H) 3. Illicit Discharge Detection and Elimination (IDDE). Each permittee must develop, implement and enforce a program to detect and eliminate illicit discharges and non-stormwater discharges, as defined in this permit.

MCM REQUIREMENT	BEST MANAGEMENT PRACTICES (BMPs)	METHODOLOGY/PURPOSE	MEASURAE	BLE GOALS	ACHIEVEMENTS AND COMPLETED GOALS	DOCUMENTATION	RESPONSIBLE PART
permittee shall develop a watershed-	Develop watershed-based Storm Sewer System Infastructure Maps for MTA Facility within UA	Each catch basin must be uniquely identified: -to facilitate control of potential illicit discharges, and -to ensure proper operation and maintenance of the structures.	Year 1:	Review existing MS4 maps that were compiled as part of the previous MS4 permit	MTA maintains existing MS4 maps which were completed as part of previous MS4 permit. These maps were developed using 2000 Census data which is a requirement of the current MS4 permit.	Maintain inventory of maps for portions of MTA facility within UA	Environmental Servic Coordinator and/or Designated Consultar
stormwater catch basins, connecting surface and subsurface infrastructure depicting the direction of in-flow and out-flow pipes, and the locations of all discharges from all outfalls operated by the permittee.	Urban Impaired Stream (UIS) STRATEGY: Priority will be given to mapping of UIS watersheds within UA. For example, the MGs listed for PY1 through PY5 will be conducted in PY1 for CBs and OFs within UA.	For each outfall, the following information must be included: -type, material, and size of conveyance; -outfall or channelized flow; -the name and location of the immediate surface waterbody or wetland to which the stormwater runoff discharges.		Identify potential updates to UA maps that must be made to meet these new IDDE requirements before June 2013	No potential updates to UA maps were idenitified during PY1. When MTA's MS4 maps and associated database were created, the specific information required (i.e., unique identifier, type/size of conveyance, immediate surface waterbody, etc.) was collected and is maintained in the database.	Maintain punchlist of potential upgrades to maps	
		If an outfall does not discharge directly to a named waterbody, identify the name and location of the nearest named waterbody to which the outfall eventually discharges.	Year 2:	Ensure that maps include all CBs and subsurface infrastructure depicting flow directions Ensure that maps include details pertaining to construction of		Maintain updated maps that include: - uniquely identified CBs and associated surfaces - flow directions - outfall description (e.g., type, material, size)	Environmental Servic Coordinator and/or Designated Consulta
			Year 3:	connecting surface associated with CBs			
				Revise maps to include the name and location of immediate surface waterbody or wetland to which each outfall discharges			
			Year 4-5:	Revise maps to identify receiving waters for oufalls that do not directly discharge to a named waterbody			Ļ
a. (ii) Each permittee shall develop and implement a prioritized dry weather outfall inspection plan based on drainage areas such as an urban impaired stream watershed, or based on a watershed	Develop prioritized dry weather inspection program	Develop a defined standard operating procedure (SOP), procedure and policy for identifying illicit discharges during dry weather inspections and the detailed steps to locate and eliminate the source	Year 1:	Review, develop and/or update the SOP, policy and protocol for identifying illicit discharges during dry weather inspections	MTA's IDDE SOP was reviewed and is being updated to ensure that the SOP is compliant with new MS4 permit requirements.	Retain written notification policy for consistently reporting suspected illicit discharges internally and externally	Environmental Servic Coordinator and/or Designee
or sub-watershed that the permittee has identified as having the greatest potential threat to the receiving water.	Urban Impaired Stream (UIS)		Year 2-5:	Implement a defined SOP with detailed steps that must be taken to locate and eliminate the source of an illicit discharge when it is identified during these inspections		Maintain source location determinations, as well as corrective actions taken to eliminate the illicit connection/discharge	*
Priority will be given in Year 1 to conducting dry weather inspections of outfalls that discharge to MTA's two highest priority watersheds. Although not located within UA, MTA expand dry weather inspection of out	conducting dry weather inspections of outfalls that discharge to MTA's two highest priority watersheds. Although not located within UA, MTA will expand dry weather inspection of outfalls to include MTA right-of-way (ROW) that intersects with the Long Creek	Conduct dry weather inspection of outfalls within UIS watersheds in UA	Year 1:		Dry weather inspections of outfalls that discharge to the two highest priority watersheds (Hart Brook and Goosefare Brook) were conducted by highway maintenance personnel during PY1.	Document dry weather inspections within UIS watersheds	Environmental Servic Coordinator and/or Highway Maintenanc Supervisor
			Year 2-5:	Expand the dry weather inspection of outfalls to include any remaining UIS within UA			

06-096CMR521(9)(b)(2)	except as provided in Part IV(H)3(b) of
00-03000000000000000000000000000000000	

TABLE 1 STORMWATER PROGRAM MANAGEMENT PLAN (SPMP) IMPLEMENTATION SCHEDULE Maine Turnpike Authority

MINIMUM CONTROL MEASURE #3 (MCM 3) - continued

MPDES Permit Part IV(H) 3. Illicit Discharge Detection and Elimination (IDDE). Each permittee must develop, implement and enforce a program to detect and eliminate illicit discharges and non-stormwater discharges, as defined this permit.

MCM REQUIREMENT	BEST MANAGEMENT PRACTICES (BMPs)	METHODOLOGY/PURPOSE	MEASURAB	LE GOALS	ACHIEVEMENTS AND COMPLETED GOALS	DOCUMENTATION	RESPONSIBLE PARTY
a. (iii) By the end of permit year five, to the extent allowable under State or local law, MaineDOT/MTA shall develop and implement a strategy to detect any illicit discharges to their open ditch system within their two highest priority watersheds.	Establish a strategy for addressing illicit discharges to open ditch systems within two highest priority watersheds (e.g., Hart Brook and Goosefare Brook)	Utilize existing mechanisms (e.g., IDDE Notification Form, Mobile SPCC Plan Spill Reporting, Highway Safety Incident Response, Annual Comprehensive Inspection conducted by HNTB) to provide consistent protocol for internal reporting through an established chain-of-command, which establishes a central point of contact for MTA to notify state and municipal enforcement authorities		to existing mechanisms to document any detected illicit discharges in open ditch system Implement revisions to document illicit discharges detected in open ditch system within MTA's two highest priority watersheds, as necessary Continue to document illicit	MTA's Spill Report Form was updated to include illicit discharge detection information. Other existing mechanisms were evaluated during Permit Year 1 and will continue to be considered to ensure illicit discharges are eliminated from open ditch systems within UA.	Maintain source location determinations, as well as corrective actions taken to eliminate the illicit connection/discharge	Environmental Services Coordinator and/or Designated Consultant
b. This permit authorizes non- stormwater discharges provided they do not contribute to a violation of water quality standards, as determined by the Department; these discharges must be addressed in the	Modify this Plan, as necessary, to address non-stormwater discharges that are identified as significant contributors of pollutants to the MS4	Ensure that this SPMP addresses identified non-stormwater discharges that are considered significant contributors of pollutants to the regulated MS4	Year 1:	discharges detected in open ditch system within MTA's two highest priority watersheds, as necessary Identify and document non- stormwater discharges as they are discovered during dry weather inspections, mapping, etc.	No non-stormwater discharges have been discovered during Permit Year 1	Maintain log of identified non-stormwater discharges that potentially contribute to a violation of water quality standards	Environmental Services Coordinator and/or Designated Consultant
Plan if they are identified by the permittee as significant contributors of pollutants to the regulated small MS4.				Revise the SPMP and this implementation schedule as necessary	No non-stormwater discharges have been discovered during Permit Year 1, therefore, no revisions to the SPMP are necessary at this time		
			Year 2-5:	Identify and document non- stormwater discharges as they are discovered during dry weather inspections, mapping, etc. Revise the SPMP and this implementation schedule as necessary			Environmental Services Coordinator and/or Designated Consultant

d in 06-096CMR521(9)(b)(2),	except as provided in Part IV(H)3(b) of

TABLE 1 STORMWATER PROGRAM MANAGEMENT PLAN (SPMP) IMPLEMENTATION SCHEDULE

GRAM MANAGEMENT PLAN (SPMP) IMPLEMI Maine Turnpike Authority

MINIMUM CONTROL MEASURE #4 (MCM 4)

MPDES Permit Part IV(H) 4. Construction site runoff control. Develop, implement and enforce a program or modify an existing program, to reduce pollutants in any stormwater runoff from construction activities that result in a land disturbance of greater than or equal to one acre. Reduction of stormwater discharges from construction activity disturbing less than one acre must be included in the program if that construction activity is part of a larger common plan of development or sale that would disturb one acre or more. Each permittee must include standard operating procedures for addressing and implementing compliance and enforcement actions.

	BEST MANAGEMENT PRACTICES (BMPs)	METHODOLOGY/PURPOSE	MEASURAE	BLE GOALS	ACHIEVEMENTS AND COMPLETED GOALS	DOCUMENTATION	RESPONSIBLE PARTY
The program will include, but not be limited to, the development and implementation of the Memorandum of Agreement (MOA) between MDEP, MTA and MDOT.	Develop and implement MEPDES MOA that establishes a program to reduce pollutants in stormwater runoff from construction activities at regulated projects. UIS Strategy: Additional BMPs in the two highest priority UIS watersheds will be addressed in the proposed MOA.	Development of a MEPDES MOA will provide permit coverage to MTA and MaineDOT associated with the duplicative requirements of the three MEPDES programs: MS4 GP, MCGP and MSGP. The proposed MOA will be reasonably consistent with the standards established by the DEP in MCMs #4 through #6 of this MS4 General Permit (GP), as well as the Maine Construction General Permit (MCGP) and DEP's Multi-Sector General Permit (MSGP).	Year 1:	Develop MEPDES MOA with DEP in a coordinated effort with MaineDOT	MTA implemented Erosion and Sedimentation Control (ESC) practices, including daily construction inspection requirements and BMPs at all MTA sites (even those less than one acre - in accordance with Chapter 500 MOA). Through binding contract language, MTA continues to require contractors (1) to comply with Chapter 500 standards for all projects; and (2) to provide NPS training certification for each OSRP.	Maintain documentation associated with MOA development process with DEP	Environmental Services Coordinator and/or Designee
				Finalize MEPDES MOA and identify specific requirements Implement MEPDES MOA and prepare annual MOA report		Maintain a copy of the established MEPDES MOA Maintain records for projects to be included in annual MOA report and associated records	

MINIMUM CONTROL MEASURE #5 (MCM 5)

MPDES Permit Part IV(H) 5. Post-construction stormwater management in new development and redevelopment.

MCM REQUIREMENT	BEST MANAGEMENT PRACTICES (BMPs)	METHODOLOGY/PURPOSE	MEASURAE	BLE GOALS	ACHIEVEMENTS AND COMPLETED GOALS	DOCUMENTATION	RESPONSIBLE PART
a. Required							
(i) Each permittee shall develop, implement, and enforce a program to address stormwater runoff from new development and redevelopment projects that disturb greater than or equal to one acre, including projects	Develop and implement MEPDES MOA that establishes a program for new development and redevelopment that addresses stormwater runoff from projects that disturb one acre or more discharging discribute unstrement the Other This	Development of a MEPDES MOA will provide permit coverage to MTA and MaineDOT associated with the duplicative requirements of the three MEPDES programs: MS4 GP, MCGP and MSGP. The proposed MOA will be reasonably consistent with the standards	Year 1:	Develop MEPDES MOA with DEP in a coordinated effort with MaineDOT	Although a MEPDES MOA was not developed with DEP, MTA continues to address stormwater runoff from new development and redevelopment projects of all sizes, within UA and throughout MTA's ROW. However, there were no projects identified in Permit Year 1 that "discharge directly to waters of the State."	Maintain documentation associated with MOA development process with DEP	Environmental Services Coordinator and/or Designee
less than one acre that are part of a larger common plan of development or sale, that discharge directly to	directly to waters of the State. This program must ensure that controls are in place that are designed to	established by the DEP in MCMs #4 through #6 of this MS4 General Permit (GP), as well as the Maine Construction General Permit (MCGP) and DEP's Multi-Sector General	Year 2:	Finalize MEPDES MOA and identify specific requirements		Maintain a copy of the established MEPDES MOA	
waters of the State other than groundwater.	prevent or minimize water quality impacts.	(MCGP) and DEP's Multi-Sector General Permit (MSGP).	Year 3-5:	Implement MEPDES MOA and prepare annual MOA report		Maintain records for projects to be included in annual MOA report and associated records	
(ii) Each permittee shall develop and implement strategies that include a combination of structural and/or non- structural best management practices	Develop and implement MEPDES MOA that addresses strategies that include appropriate structural and non-structural BMPs.		Year 1:	Develop MEPDES MOA with DEP in a coordinated effort with MaineDOT	MTA continues to train employees internally to identify appropriate strategies that include both structural and non-structural BMPs, as well as rely on design engineers to meet Chapter 500 standards	Maintain documentation associated with MOA development process with DEP	Environmental Services Coordinator and/or Designee
(BMPs) appropriate for its regulated small MS4.			Year 2:	Finalize MEPDES MOA and identify specific requirements		Maintain a copy of the established MEPDES MOA	
			Year 3-5:	Implement MEPDES MOA and prepare annual MOA report		Maintain records for projects to be included in annual MOA report and associated records	
(iii) To ensure adequate long-term operation and maintenance of post construction BMPs, each permittee shall develop, as part of its Stormwater Program Management Plan, an approved BMP inspection schedule that at a minimum stipulates that new BMPs are inspected at least once during the first year of installation.	Develop and implement MEPDES MOA that includes guidelines for post- construction BMPs inspections. Post construction BMP inspections must determine if the BMP is adequately maintained and is functioning as intended or requires maintenance. If the post construction BMP requires maintenance, provide a record of the deficiency and corrective action(s) taken.	Each permittee shall include the following in their annual report: -the cumulative number of post construction BMPs discharging directly into waters of the State other than groundwater or into their separate storm sewer system; -the number of sites with documented functioning post construction BMPs; and -the number of sites requiring routine maintenance or remedial action to ensure that the post construction BMP is functioning as intended.	Year 1:	Develop MEPDES MOA with DEP in a coordinated effort with MaineDOT	MTA has developed an O&M schedule that incorporates annual inspection requirements for all newly installed structural BMPs. - No significant projects with BMPs were identified within UA in Permit Year 1 (even newly constructed MTA Headquarters is located oustide UA). - Therefore, no development/redevelopment sites within UA were identified as discharging directly into waters of the State in Permit Year 1. - Although no sites were located within UA and/or identified during Permit Year 1, MTA continues to monitor ROW for existing BMPs that require maintenance to ensure that they function as intended.	Maintain documentation associated with MOA development process with DEP	Environmental Services Coordinator and/or Designee
			Year 2:	identify specific requirements		Maintain a copy of the established MEPDES MOA	
			Year 3-5:	Implement MEPDES MOA and prepare annual MOA report		Maintain records for projects to be included in annual MOA report and associated records	

TABLE 1 STORMWATER PROGRAM MANAGEMENT PLAN (SPMP) IMPLEMENTATION SCHEDULE Maine Turnpike Authority

MINIMUM CONTROL MEASURE #6 (MCM 6)

MPDES Permit Part IV(H) 6. Pollution prevention (P2)/good housekeeping in community/facility operations. This MCM has the ultimate goal of preventing or reducing pollutant runoff from MaineDOT's/MTA's roads, other paved surfaces, infrastructure, and facilities through the development and implementation of an operation and maintenance (O&M) program. The O&M program must include the following:

MCM REQUIREMENT	BEST MANAGEMENT PRACTICES (BMPs)	METHODOLOGY/PURPOSE	MEASURAE	BLE GOALS	ACHIEVEMENTS AND COMPLETED GOALS	DOCUMENTATION	RESPONSIBLE PAR
a. Required i. By the end of permit year one, each permittee shall develop an inventory of potential pollutant sources and associated operations conducted in, on or associated with facilities, buildings, roads, travel ways including right-of-way owned or operated by the permittee that have the potential to cause or contribute to stormwater or surface water pollution. By the end of permit year two, the permittee shall develop written operation and maintenance procedures that include maintenance schedules and inspection procedures to ensure long term operation of structural and non-structural controls and reduce stormwater pollution to the maximum extent possible.	 Develop and implement MEPDES MOA that includes an O&M Plan that addresses potential pollutant sources and O&M procedures, such as: (1) proper use, storage and disposal of petroleum and non petroleum products, hazardous materials, waste materials, pesticides and fertilizers including minimizing the use of these products, and an alternative product analysis; (2) spill response and prevention; (3) vehicle and equipment storage, maintenance and fueling; (4) landscaping and lawn care including, where applicable and not subject to other federal regulations, an evaluation of reduced mowing frequencies, establishing and maintaining buffers, cutting vegetation within 100 feet of a stormwater conveyance or surface water; (5) erosion and sedimentation control; and (6) disposal of road-killed wildlife. 	Development of a MEPDES MOA will provide permit coverage to MTA and MaineDOT associated with the duplicative requirements of the three MEPDES programs: MS4 GP, MCGP and MSGP. The proposed MOA will be reasonably consistent with the standards established by the DEP in MCMs #4 through #6 of this MS4 General Permit (GP), as well as the Maine Construction General Permit (MCGP) and DEP's Multi-Sector General Permit (MSGP).	Year 1:	Develop MEPDES MOA with DEP in a coordinated effort with MaineDOT	 MTA developed and implemented an O&M schedule for newly installed BMPs located throughout MTA's ROW, not just within UA, during Permit Year 1. MTA does not operate any of these newly installed BMPs and/or Maintenance Garages within UA. Furthermore, MTA does not anticipate that petroleum and/or non-petroleum products (e.g., potential pollutant sources) to be stored, used or disposed of within UA areas. However, MTA already maintains the following policies, procedures and plans: (1) Spill Prevention, Control and Countermeasures (SPCC) Plans with integrated Stormwater Pollution Prevention Measures for all MTA Highway/Equipment Maintenance Garages that address the proper use, storage and disposal of petroleum products, as well as non-petroleum products and other hazardous materials; (2) Spill response and prevention measures have been established at these facilities in the SPCC Plans, as well as in MTA's Mobile SPCC Plan that is implemented throughout all MTA ROW; (3) The integrated stormwater pollution prevention measures incorporated in these Plans address vehicle and equipment storage practices, maintenance and refueling; (4) Post-construction requirements for newly installed structural BMPs, including an O&M schedule for mowing and inspections in accordance with applicable Chapter 500 requirements, were developed during Permit Year 1; (5) Construction and post-construction inspection requirements have been implemented for all projects (even those less than 1 acre) 	Maintain documentation associated with the O&M schedule and other existing documents relevant to implementing MCM 6	Environmental Servi Coordinator and/or Designee
				Finalize MEPDES MOA and identify specific requirements	have been implemented in accordance with the Chapter 500 MOA;	Maintain a copy of the established MEPDES MOA	
			Year 3-5:	Implement MEPDES MOA and prepare annual MOA report		Maintain records for projects to be included in annual MOA report and associated records	↓ ↓
ii. Using training materials that are available from the EPA, the State, regional stormwater groups or other organizations, Guidelines and Standard Operating Procedures for Stormwater Phase II Communities in Maine volumes 1 and 2, and the	Develop Stormwater Pollution Reduction Training Program for contractors and MTA employees	The existing training programs conducted for MTA employees will be reviewed and updated, as necessary, to include additional information pertaining to stormwater pollution prevention and ESC BMPs from the resources detailed in the GP.	Year 1:	program that addresses stormwater pollution provention, as well as erosion and sediment control	As previously detailed in MCM 1,MTA's SPCC training program was conducted in May and June 2009 and included stormwater pollution prevention, as well as erosion and sediment controls, construction and post-construction inspections and BMP requirements.	See MCM #1	See MCM #1
ThinkBlueMaine website, this program must include employee training to prevent and reduce stormwater pollution from permittee operations and facilities. The		Because MTA does not conduct training for contractors, MTA will rely on contractors to become certified through the DEPs Non- Point Source Training Center or an equivalent program. Contractors will provide		Revise existing training program to incorporate additional information from resources identified in GP	identified in the GP.		
permittee shall report annually on the types of training presented, the number of employees and contractors that received training, the length of the training and training effectiveness.	proof of certification to MTA as part of the		Review current files to ensure that contractors are certified by DEP in stormwater pollution prevention, as well as erosion and sediment control	MTA continues to rely on the DEP's NPS Training Program to certify contractors; but MTA obtains ESC certification from all contractor's OSRPs.			
				Include the required training information in the annual report	Completed training documentation is included as part of the PY1 Annual Report.		
			Year 2-5:	Continue training program and annual reporting		↓	↓

TABLE 1 STORMWATER PROGRAM MANAGEMENT PLAN (SPMP) IMPLEMENTATION SCHEDULE Maine Turnpike Authority

MINIMUM CONTROL MEASURE #6 (MCM 6) - continued

MPDES Permit Part IV(H) 6. Pollution prevention (P2)/good housekeeping in community/facility operations. This MCM has the ultimate goal of preventing or reducing pollutant runoff from MaineDOT's/MTA's roads, other paved surfaces, infrastructure, and facilities through the development and implementation of an operation and maintenance (O&M) program. The O&M program must include the following:

MCM REQUIREMENT	BEST MANAGEMENT PRACTICES (BMPs)	METHODOLOGY/PURPOSE	MEASURAB	LE GOALS	ACHIEVEMENTS AND COMPLETED GOALS	DOCUMENTATION	RESPONSIBLE PAR
a. Required							
iii. Each permittee shall develop and implement a program to sweep all paved streets and parking lots maintained by the permittee at least	Develop and implement MEPDES MOA that includes an O&M Plan that addresses sweeping of paved surfaces	Development of a MEPDES MOA will provide permit coverage to MTA and MaineDOT associated with the duplicative requirements of the three MEPDES programs: MS4 GP,	Year 1: Year 2:	Develop MEPDES MOA with DEP in a coordinated effort with MaineDOT Finalize MEPDES MOA and	Although a MEPDES MOA was not developed during Permit Year 1, MTA continued to implement the existing annual sweeping program for the mainline and associated areas.	Maintain documentation associated with MOA development process with DEP Maintain a copy of the established MEPDES	Environmental Servi Coordinator and/or Designated Consulta
once a year as soon as possible after snowmelt.		MCGP and MSGP. The proposed MOA will be reasonably consistent with the standards established by the DEP in MCMs #4 through #6 of this MS4 General Permit (GP), as well	Year 3-5:	identify specific requirements Implement MEPDES MOA and prepare annual MOA report		MOA Maintain records for projects to be included in annual MOA report and associated records	
	Continue existing annual sweeping program established under previous MS4 permit cycle	as the Maine Construction General Permit (MCGP) and DEP's Multi-Sector General Permit (MSGP).	Year 1:	Continue to implement MTA's existing annual sweeping program	Sweeping was conducted within all UA with priority given to sweeping within UIS watersheds (Hart Book and Goosefare Brook) as soon as possible after snow melt.	Maintain O&M documents for sweeping program	Highway Maintenar staff
	UIS Strategy: Priority will be given to sweeping within two highest priority UIS watersheds as soon as possible after snowmelt.		Year 2-5:	Continue to implement MTA's existing annual sweeping program		Maintain O&M documents for sweeping program	Highway Maintena staff
iv. The permittee shall develop and implement a program to evaluate and, if necessary, clean catch basins and other stormwater	Develop and implement MEPDES MOA that includes an O&M Plan that addresses CB inspections and cleanouts		Year 1:	Develop MEPDES MOA with DEP in a coordinated effort with MaineDOT	MTA continues to clean out catch basins of accumulated sediments and debris on an annual basis. Remove sediments are disposed of accordance with an existing Memorandum of Understanding (MOU) with DEP.	Maintain documentation associated with MOA development process with DEP	Environmental Serv Coordinator and/or Designated Consul
structures that accumulate sediment at least once every other year and dispose of the removed sediments	UIS Strategy: Priority will be given to cleaning out catch basins within two highest priority UIS		Year 2: Year 3-5:	identify specific requirements		Maintain a copy of the established MEPDES MOA Maintain records for projects to be included in	
in accordance with current state law.	watersheds before others within UA.		Tear 5-5.	prepare annual MOA report		annual MOA report and associated records	
	Continue existing annual catch basin cleanout program established under previous MS4 cycle		Year 1:	Continue to implement MTA's existing annual catch basin cleanout program	Catch basins were cleaned out and IDDE inspection logs and catch basin cleanout logs are maintained at each MTA highway maintenance facility.	Maintain O&M documents for catch basin cleanout program	Highway Maintena staff
			Year 2-5:	Continue to implement MTA's existing annual catch basin cleanout program		Maintain O&M documents for catch basin cleanout program	Highway Maintena staff
v. The permittee shall evaluate and implement a prioritized schedule, as necessary, for repairing or upgrading conveyances, structures and outfalls of the regulated small MS4.	Develop and implement MEPDES MOA that includes an O&M Plan that includes a prioritized schedule for repairing and upgrading MS4 associated infrastructure.		Year 1:	Develop MEPDES MOA with DEP in a coordinated effort with MaineDOT	As part of the annual MS4 inspection and cleanout program already developed by MTA, any potential repairs are identified thus triggering the required repair, as needed. Furthermore, MTA's primary construction contractor (HNTB) conducts an annual inspection of MTA ROW and identifies necessary upgrades to conveyances not only in UA, but throughout all of MTA's ROW.	Maintain documentation associated with MOA development process with DEP	Environmental Ser Coordinator and/o Designated Consu
			Year 2:	identify specific requirements		Maintain a copy of the established MEPDES MOA	+
			Year 3-5:	Implement MEPDES MOA and prepare annual MOA report		Maintain records for projects to be included in annual MOA report and associated records	
	Continue existing annual comprehensive inspection of MTA infrastructure and operations conducted by HNTB		Year 1:	Continue to implement MTA's existing annual comprehensive inspection program of all infrastructure/ operations	HNTB continues to conduct an annual inspection of the MTA ROW, which is supplemented by dry weather inspections conducted by MTA's Highway Maintenance and/or Engineering departments.	Maintain annual inspection report with recommendations for upgrades and repairs	HNTB's MTA contr services staff
	UIS Strategy: Additional information will be provided in the inspection report regarding conveyances, outfalls, etc. in the two highest priority watersheds		Year 2-5:	•		Maintain annual inspection report with recommendations for upgrades and repairs	HNTB's MTA contr services staff
vi. By the end of permit year two, the permittee shall develop and implement a stormwater pollution prevention plan ("SWPPP") for	Develop and implement MEPDES MOA that includes an O&M Plan that addresses SWPPP requirements for vehicle maintenance facilities within		Year 1:	DEP in a coordinated effort with MaineDOT	Other than the proposed development of a MEPDES MOA with DEP, no action is required until Permit Year 2.	Maintain documentation associated with MOA development process with DEP	Environmental Ser Coordinator and/o Designated Consu
vehicle maintenance facilities operated by the permittee within the UA unless the facility is currently	UA	↓ ↓	Year 2:	identify specific requirements		Maintain a copy of the established MEPDES MOA	
regulated under Maine's Industrial Stormwater Program.			Year 3-5:	Implement MEPDES MOA and prepare annual MOA report		Maintain records for projects to be included in annual MOA report and associated records	



ATTACHMENT A

TRAINING DOCUMENTS


MAINE TURNPIKE AUTHORITY ANNUAL ENVIRONMENTAL TRAINING


- OIL SPILL PREVENTION CONTROL AND COUNTERMEASURES (SPCC)
- STORMWATER POLLUTION PREVENTION
- EROSION & SEDIMENTATION CONTROL

Prepared and conducted by GZA GeoEnvironmental, Inc.

MAY 2009







SPCC Regulatory Background

MAY 2009

- Federal Regulations set standard - EPA's Oil Pollution Prevention Regulations (40 CFR 112)
- Supplemental State Rules
 - CMR Chapter 800 and 801 -- Identification and Remediation of Oil and Hazardous Matter

SPCC Regulatory Background

ENFORCEMENT OF REGULATIONS

- EPA conducts unannounced inspections and may assess penalties up to \$27,500 per day - Aggressive Enforcement Program!!
- · DEP may also inspect facilities

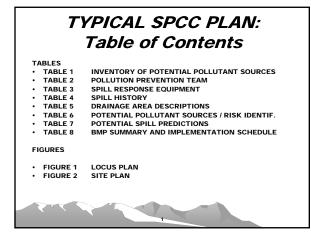


TYPICAL SPCC PLAN: Table of Contents

SUMMARY INFORMATION PAGE

CERTIFICATION AND MANAGEMENT APPROVAL SPCC MANAGEMENT RECORD OF REVIEWS

- REVISION LOG 1. 0 Introductio
- 2. 0 Site and Facility Information
- 3. 0 Roles and responsibilities 4. 0 Spill and Emergency Response Proce ures
- 5. 0 Spill Reporting Requirements (external) 6. 0 Spill Potential and Prevention
- 7.0 Preventive Measures
- 8. 0 Certification Of The Applicability Of The Substantial Harm Criteria
- 9. 0 Applicable State, Tribal Or Local Requirements
- 10. 0 Maintaining An Updated Plan
- 11.0 Signatures and Making Plans Available
- 12.0 Retention of Records





MOST IMPORTANT PARTS OF SPCC PLAN

- FIGURE 2
 - Oil Storage Locations
 - Drainage Features (described in Table 5)
- APPENDIX B THROUGH APPENDIX F
 - App B Emergency Spill Info (see Table 3)
 - App C Notification Info
 - App D Spill Report Form
 - App F Inspection Forms

THIS FACILITY SPECIFIC INFORMATION IS PROVIDED IN TRAINING HANDOUTS FOR REFERENCE TODAY!!! OIL STORAGE LOCATIONS: TWO QUESTIONS: #1 Where are quantities of oil stored or handled at your Maintenance Facility? USE FIGURE 2 HANDOUT TO CHECK YOUR ANSWER(S)

Now #2....What if there was a release from these locations, where would the spill go?

LET'S FIND OUT ...












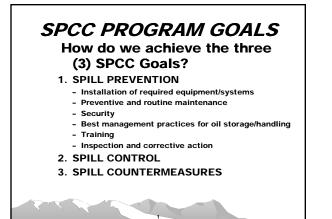








SPECE PROGRAM GOALS THREE GOALS 1. SPILL PREVENTION 2. Prevent spills before they happen 3. SPILL CONTROL 3. Control spills before they reach the environment 3. SPILL COUNTERMEASURES 4. Establish response procedures in the event of a spill



Spill Prevention BMPs

- TANK MONITORING AND ALARM SYSTEMS
- Veeder-Root monitoring systems on ASTs at several MTA maintenance facilities
 - Inventory monitoring
 Leak detection
 - Leak detection
- Level alarms and overfill protection on ASTs, USTs, and holding tanks
- Routine checks and preventive maintenance
 on monitoring/warning systems









Spill Prevention BMPs


• ANNUAL TRAINING

- Initial training 2002
- Annual updates and reviews for significant changes (e.g., new tank installation)
- New employees or changes in job duties

Spill Prevention BMPs

INSPECTIONS – REQUIRED MONTHLY*

- Tanks/Containers/Equipment are checked for the following: – signs of spills or leakage
 - signs of splits of leakage
 good condition (i.e., not rusted, dented, etc.)
 - properly closed
 - fuel lines not leaking
 - containers or equipment are placed for easy access
- proper labeling of drums, tanks, containers
- secondary containment in good condition
 accumulation of material within secondary
- accumulation of material within secondary containment
 CORRECTIVE ACTIONS TO BE NOTED ON INSPECTION FORM
- CORRECTIVE ACTIONS TO BE NOTED ON INSPECTION FOR
 RECORDS TO BE MAINTAINED ON-SITE IN SPCC PLAN



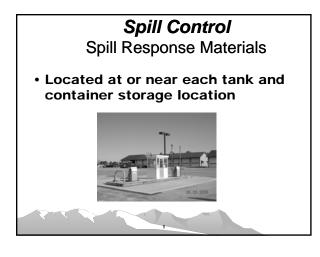
Acchieving Spill Control 9. esenon immediately to alarms. 9. Tovide secondary containment for all tanks and containers. 9. Oil drums/containers are stored on "spill pallets". 9. di drums/containers are stored on "spill pallets". 9. forform regularly scheduled tests on monitoring systems to ensure that they are operational, including leak detection and overfill protection. 9. Employ temporary containment systems during transfers. 9. Report all spills and unusual observations to supervisor

Spill Control BMPs

- Leak detection systems
- Monitoring and inspections
- Secondary containment
- Spill response equipment and supplies
- Security
- BMPs during transfers and operations with high spill potential










Spill Control Spill Response Materials

Spill materials include:

- Absorbent pads and Spill Magic
- Pig Co ® 65 gallon Overpak Spill Kit containing the following equipment/material:
 - ☺ 10-48 in. Socks; 6-10 ft. Socks; 6-Pillows; 56-Wipers; 40 PIG® Mat Pads; 6-Disposal bags & ties; 6-Tamper Proof Labels; 1-Emergency Response Guidebook; 1-Instruction Manual
- Spill mats for covering catch basins/floor drains
- Protective Gloves/Suits and Safety Glasses/Goggles
- Caution tape for securing spill area
- Shovels and bags for collection of clean-up material







Spill Countermeasures

Steps in an Oil Spill

Observation and Evaluation / Assess Situation
 Reporting and Seeking Assistance (Contact
 SPCC Emergency Coordinator)
 □Initial Containment / Protect Receptors
 Containment (stop or contain the spill)
 Spill Cleanup
 GFollow-Up/Incident Analysis
 Restoration/Compensation

 REMEMBER: Personal safety is top priority!!! You should attempt to contain the spill only if you and others are not endangered by doing so.
 SEE HANDOUT of Appendix B



Response to spill will vary depending on type of spill

Incidental spills:

- MTA employees can respond

Non-Incidental spills:
 - Certified contractor will respond

Spill Countermeasures

What is an incidental spill?

- Incidental spills: "Incidental spills" are considered those spills:
 - in which personnel are familiar with the hazards associated with the spilled material; and
 - . containment and response do not pose
 - potential safety or health hazards;
 - . can be controlled in the immediate release area; and
 - which do NOT reach the environment; and
 which are less than 5 gallons.

Spill Countermeasures

For Incidental Spills ONLY

- 1. Assess the spill situation (source, material, quantity, limits).
- 2. REMEMBER: Personal safety is top priority!!! -attempt to contain spill only if you can do so without risk!
- 3. Extinguish all source of ignition.
- 4. Use personal protective equipment (PPE) as appropriate for hazards of the spilled material and your level of training

Spill Countermeasures


For Incidental Spills ONLY

- 5. Evacuate unnecessary personnel -secure spill area w/ caution tape
- 6. Protect potential receptors/cut off migration pathways
- 7. STOP THE LEAK and CONTAIN THE SPILL!!!
- 8. Use appropriate spill response equipment
- 9. Assist with Spill report and any follow up as requested



For Non-Incidental Spills:

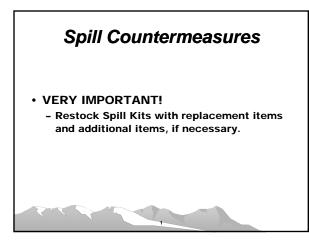
- REMEMBER: Personal safety is top priority!!!
- Cover/protect floor drains & catch basins, if you can do so without risk.
- Evacuate and secure the spill area.
- Immediately report the spill to SPCC Emergency Coordinator (EC)
- EC will notify MTA Communications Center and John Branscom, MTA Environmental Coordinator, and decide whether outside assistance is needed
- If required, MTA Communication Center will contact emergency response agencies and Maine DEP.
- Provide as much information as possible about the spill (e.g., nature of spill, location and quantity of oil released).
- Remain close to the site to direct responders to the spill location (as long as you are in a safe position).




Spill Countermeasures

Document ALL spills:

- Ensure that SPILL REPORT FORM has been completed, reviewed with affected parties, signed and filed in SPCC Plan and with MTA Environmental Services Coordinator
- Discuss what must be done to prevent another occurrence
 - Was the response quick and effective?
 - Should anything be done to enhance the prevention, control and/or response system?







Regulatory Background

EPA's Clean Water Act (40 CFR 122)

- "...no one has the right to pollute the waters of the united States..."
- Authority under the National Pollutant Discharge and Elimination System (NPDES)
- Authority delegated to Maine DEP
 - Maine Pollutant Discharge and Elimination System (MPDES) permits and programs

Regulatory Background

Maine DEP MPDES Programs

"...regulate construction, industrial activities and municipal storm seweres..."

- Requirements under Maine DEP
- Chapter 500 Stormwater Management for New Development and Redevelopment
- Chapter 529 General Permit for the Discharge of Stormwater from MDOT/MTA Municipal Separate Storm Sewer Systems
 - Applicable within Urbanizes Areas
- NEW!! Requirements in Urban Impaired Streams

REGULATORY BACKGROUND

- TO SATISFY THE REGULATORY REQUIREMENTS, MTA HAS DEVELOPED....
- Storm Water Program Management Plan (SPMP) for all regulated UAs along Turnpike
 - 2008 New 5-year Plan!
 Catch basin cleanout program
 - Catch basin cleanout program
 Outfall inspection program
 - Stormwater Awareness Plan
 - BMP Adoption Plan
- Good housekeeping BMPs for all maintenance facilities
 Regardless of location (e.g., UA or non-UA)
- Construction inspection checklist for ALL projects
 Regardless of location and size

PROGRAM OVERVIEW : Storm Water Training

1

- Introduction
- Best Management Practices (BMPs) at your Maintenance Facilities
- Requirements in Urbanized Areas (UAs) along Turnpike
 - Illicit Discharge Detection and Elimination Program
 - Catch Basin (CB) cleanouts and assessments
 - CB and Outfall inspections

PROGRAM OVERVIEW : Storm Water Training

- Best Management Practices (BMPs) when conducting earthwork projects
 - Regardless of size
 - All projects included
 - Reference MaineDOT BMP Manual
- Inspection and Maintenance required for all newly installed structural BMPs
 - For example, infiltration basins at West Gardiner

SO...

where are these UAs subject to storm water regulations?

- "Urbanized Areas" Include:
 - Sabattus Mile 83.6 to 84.3
 - Lewiston all of Lewiston
 - Auburn Mile 75.0 to 75.6 and 78.9 to 79.4
 - Falmouth Mile 51.8 to 53.4 and Exits 52, 53
 - Portland Mile 46.7 to 51.8, Exits 46, 47, 48
 - Scarborough Mile 41.0 to 42.0
 - Saco Mile 33.0 to 35.7, Exit 36 approach ramp
 - Biddeford Mile 32!0 to 33.0

SO... is your Maintenance Facility located within these UAs?

NO, BUT....MTA has implemented "good housekeeping" BMPs at all **Maintenance Facility to minimize** the potential for storm water pollution.

Because

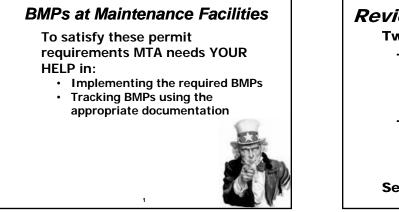
DEP states:

...the effect stormwater runoff has on the water quality of Maine waters is impacted by the level of effort put into the construction, operation, and maintenance of MTA's stormwater infrastructure. Polluted water entering the storm drain system and discharged untreated directly to waterbodies is used for drinking, fishing, and swimming, which impacts everyone in Maine.

BMPs at Maintenance **Facilities**

Many MTA Maintenance Facility Activities May Have the Potential **To Impact Storm Water**

- Equipment Storage
- Vehicle Maintenance and Washing
- Material Handling and Storage
 - Oil and Petroleum Products
 - Sand and Salt
 - Waste and Excess Material Storage 1
 - Painting




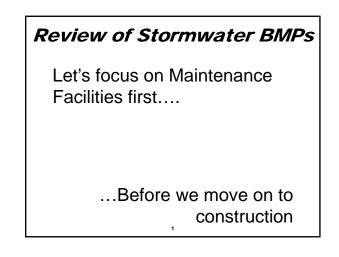
Review of Stormwater BMPs


Two types of BMPs:

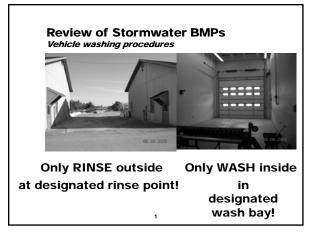
- Non-structural
 - Operational and pollution-prevention type practices to prevent pollutants from entering stormwater runoff - Ex: Good housekeeping practices
- Structural
 - Engineered and constructed systems designed to provide water quantity or quality control
 - Ex: Sedimentation trap

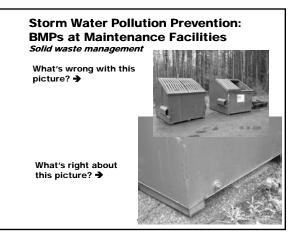
Sedimentation trap = Catch basin



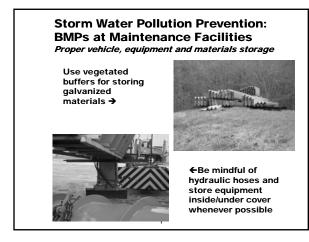


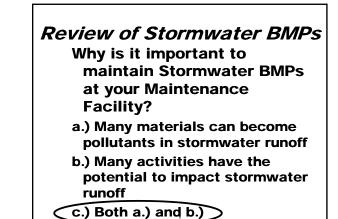


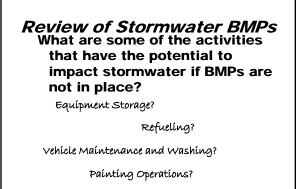






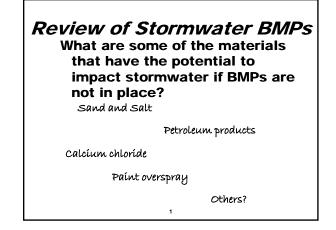







1

Others?







MINIMUM CONTROL MEASURES

- 1.Public Education and Outreach
- 2. Public Involvement and Participation
- 3.Illicit Discharge Detection and
 - Elimination
 - •CB cleanout and assessments
 - •CB and Outfall inspections
- 4.Construction Storm Water Runoff Control
- 5.Post-Construction Storm Water Management
- 6.Pollution Prevention/Good Housekeeping

ILLICIT DISCHARGE DETECTION AND ELIMINATION (IDDE) PROGRAM

- IDDE Program has been implemented within all Urbanized Areas (UAs) over five years
 - Mapping has been conducted by Scott Lachance and GZA using GPS data points collected for all CB and outfalls within UA
 - Maps have been provided to each HM/EM Facility
- Dry Weather Inspections of Storm Water Catch Basins and Outfalls within UAs
 - Initial inspection performed when mapped
 - GZA has performed follow up dry weather inspection throughout summer months
 - Not sure who will be doing inspections this year?
 GZA or MTA Highway Maintenance?
 - Always be looking for flow in periods where there has been little or no rainfall ¹

Illicit Discharge Detection and Elimination

What does ILLICIT DISCHARGE mean?

- "...any non-permitted discharge to...the waters of the State that does not consist entirely of
- **Stormwater** or authorized non-stormwater discharges identified in Part IV(H)(3)(b)." For example,
- 1. Illegal tie-in from sewer discharge
- 2. Chemical discharge from mill
- 3. Laundry or car wash discharges containing detergent

But, there are also ...

Authorized non-stormwater discharges

Authorized Non-Stormwater Discharges

Landscape irrigation

Diverted stream flows

Pising ground waters

Uncontaminated ground water in filtration (as defined at 40 CFR 35.2005(20))

Uncontaminated pumped ground water

Uncontaminated flows from foundation drains

Air conditioning and compressor condensate

Flows from uncontaminated springs

Uncontaminated flows from found space pumps

Uncontaminated flows from footing drains
Lawn water runoff

Flows from riparian habitats and wetlands

Residual stret wash water (where spills/leaks of foxics or hazardous materials
have not occurred, unless all spilled material has been removed and detergents are
not used

Hydrant flushing and fire fighting activity runoff
 Water line flushing and discharges from potable water sources

1


Illicit Discharge Detection and Elimination

What does ILLICIT DISCHARGE mean?


"...any non-permitted discharge to...the waters of the State that does not consist entirely of stormwater or authorized non-stormwater discharges identified in Part IV(H)(3)(b)."

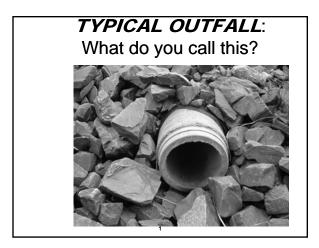
If an ILLICIT DISCHARGE is identified, it must be:


- 1. Documented using the IDDE notification form; and
- 2. Reported to the Environmental Services Coordinator right away










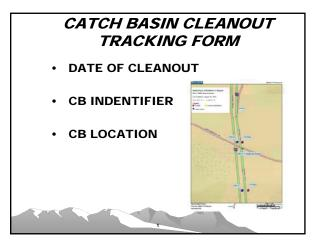



















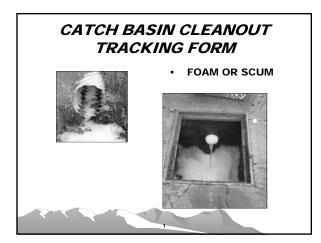





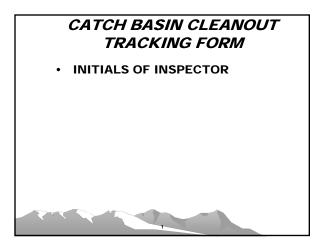












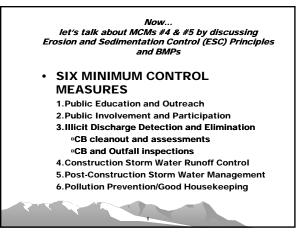













EROSION & SEDIMENTATION CONTROL There have been a number of changes to rules involving earthwork projects:

"What are the changes and new requirements that I need to be aware of in Highway Maintenance Operations?"

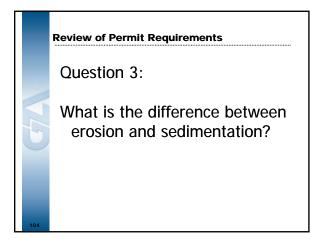


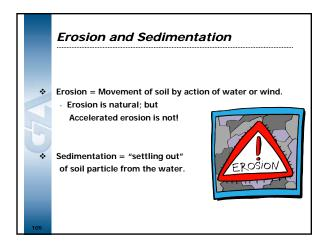
Review of Permit Requirements

How can all of this data be tracked?

MaineDOT requires Foremen to


- Conduct inspections of existing and new BMPs
- Prepare project-specific Erosion and Sedimentation Control (ESC) Plans
- Maintain hay bales in truck at all times during construction season











Temporary Stabilization Method


Ditch Stabilization

All disturbed ditches shall be stabilized by the end of each workday.


 Stabilization shall be maintained on a daily basis
 Erosion control blanket shall be installed in the bottom of all ditches except where a stone lining is planned. Seed shall be applied prior to the placement of the blanket.











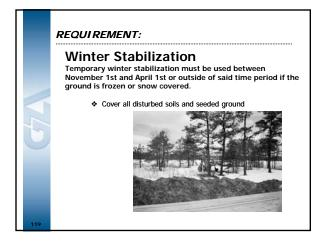















Review of Permit Requirements


Implementing appropriate BMPs, as described in Maine DOT's Stormwater BMPs Manual, to all MTA related activities will help to minimize stormwater pollutants introduced to Maine's waterbodies.

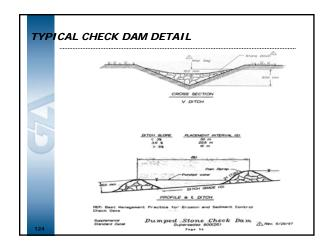


Newly installed BMPs must be tracked and inspected in first year



- MaineDOT BMP Manual is a good resource for:
 - Details of structural BMPs
 - Summary of MOA, regulations and other background information
- BMPs are more plentiful and more frequent
 - Use a daily log to document earthwork
 - Must track all projects regardless of size and location
- Implement SPCC measures

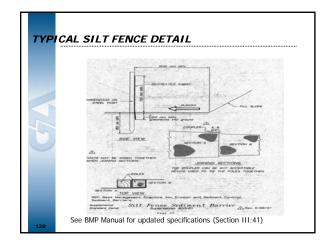












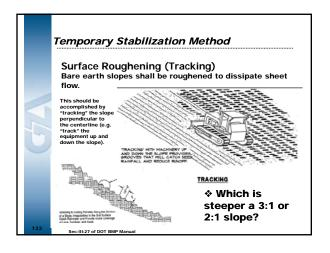


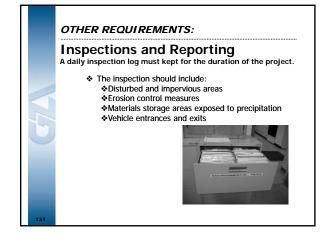


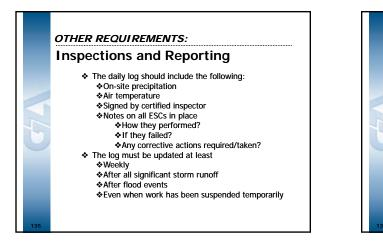


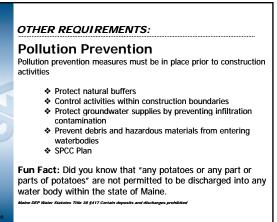


























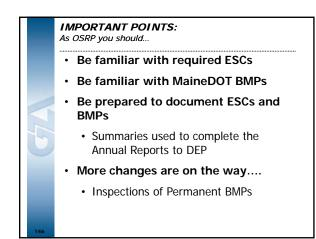












REMEMBER:

...the effect stormwater runoff has on the water quality of Maine waters is impacted by the level of effort put into the construction, operation, and maintenance of MTA's stormwater infrastructure. Polluted water entering the storm drain system and discharged untreated directly to waterbodies is used for drinking, fishing, and swimming, which impacts everyone in Maine.



Maine Turnpike Authority MS4 Stormwater Awareness Plan

Developing and implementing a Stormwater Awareness Plan is a requirement of the Maine Department of Environmental Protection's (DEP's) General Permit for the Discharge of Stormwater from Maine Department of Transportation (MaineDOT) and Maine Turnpike Authority (MTA) Municipal Separate Storm Sewer Systems (MS4s). Since MTA is subject to this MS4 permit and its six Minimum Control Measures (MCMs), Part IV(H)(1)(a)(i) requires MTA to conduct Public Education and Outreach (MCM #1) efforts that "continue raising awareness of stormwater issues amongst employees and contractors."

1.0 PERMIT LANGUAGE

Part IV(*H*)(1) of the MS4 Permit establishes three goals for MCM #1 - *Public Education and Outreach on Stormwater Impacts*. These include the following:

- 1. To raise awareness that polluted stormwater runoff is one of the most significant sources of water quality problems for Maine's waters;
- 2. To motivate staff and contractors to use Best Management Practices (BMPs) which reduce polluted stormwater runoff; and
- 3. To reduce polluted stormwater runoff as a result of increased awareness and utilization of BMPs.

In addition to continuing outreach efforts from the previous MS4 Permit (e.g., 5-year cycle)¹, MTA must satisfy these three goals by also continuing to raise awareness of stormwater among MTA employees and contractors. The progress and effectiveness of the Plan and associated efforts must then be evaluated and included in each annual report submitted to Maine DEP in accordance with *Part IV(J)* of the MS4 Permit. As part of this evaluation, MTA must include an assessment of process indicators and impact indicators to evaluate efforts in meeting these goals. In the fifth annual report, the BMP Adoption Plan shall be reviewed fully and include analysis of the process and impact indicators.

Process indicators are related to the execution of the program, such as (1) percent or number of employees who attend a training session; or (2) completion of a particular action item (e.g., distributing posters to employee work place and/or contractor job site).

Impact indicators are related to the achievement of the goals and objectives of the program, such as (1) observable/measurable effects on behavior; or (2) percent or number of employees to describe sources of storm water pollution, proper spill response, or maintenance of a BMP.

¹ Public education and outreach efforts continued from the previous MS4 permit cycle include (but are not limited to) conducting annual stormwater pollution prevention/spill prevention control and countermeasures (SPCC) training to MTA maintenance and engineering employees, as well as other Measurable Goals that can be found in MTA's Stormwater Program Management Plan (SPMP) dated December 2008.

2.0 COVERAGE AREA

This plan has been developed for implementation by MTA to meet MS4 Permit requirements for Urbanized Areas (UAs) within MTA's right-of-way (ROW).

3.0 OBJECTIVE

The objective of this Stormwater Awareness Plan is to raise awareness among MTA employees and contractors regarding stormwater issues. For example, stormwater runoff is one of the most significant sources of water quality problems for Maine's waters.

The goal of the Stormwater Awareness Plan is to provide information relative to stormwater impacts in an effort to raise awareness of MTA employees. For example, 100% of Highway Maintenance employees and Engineering Inspectors will attend training sessions at which stormwater issues and impacts will be addressed. Additionally, MTA will also work to raise awareness among MTA employees in other departments, such as Fare Collections by providing abbreviated Stormwater/Spill Prevention and Response training to supervisors and managers who will in turn inform additional employees regarding stormwater issues relative to MTA operations.

The goal of this Plan is to also raise awareness of contractors by providing this Plan, as well as the Targeted BMP Adoption Plan (which is designed to motivate employees and contractors to use BMPs to reduce polluted stormwater runoff), prior to starting work on MTA projects.

4.0 MESSAGE

The message MTA will strive to impart on employees and contractors will relate to the potential impacts their activities may have on stormwater runoff and water quality in Maine. The message statement is:

"The effect stormwater runoff has on the water quality of Maine waters is impacted by the level of effort put into the construction, operation, and maintenance of MTA's stormwater infrastructure. Polluted water entering the storm drain system and discharged untreated directly to waterbodies is used for drinking, fishing, and swimming, which impacts everyone in Maine."

4.1 OUTREACH TOOL(S) AND DISTRIBUTION

This Stormwater Awareness Plan and message will be provided to each MTA employee at annual training sessions and also to each contractor before commencement of work, in addition to the Targeted BMP Adoption Plan.

MTA has established or will rely on a number of outreach tools including the following:

- Existing stormwater training programs
 - For MTA employees, the internal training program will be evaluated annually (and updated, as needed) to include storm water topics in order to assess process and impact indicators; and

- For contractors, MTA continues to require an On-Site Responsible Party (OSRP) certified by DEP's NPS Training Program to be knowledgeable of stormwater, specifically erosion prevention, sedimentation control and other potential impacts to water quality in Maine.
- Stormwater information packages to raise awareness and encourage utilization of targeted BMPs
 - For MTA employees, information will be provided during annual and supplemental training sessions. Informational packages may also be provided via MTA's newsletters and memos posted to employee bulletin boards, as well as through employee meetings, including quarterly Environmental Health & Safety Committee meetings.
 - For contractors, MTA will continue to include contractual requirements provided in the standard contract language that establishes the anticipated expectations for performance and payment. Stormwater information will be discussed or provided to contractors prior to starting work (e.g., at Pre-Construction meetings).

4.2 TIMELINE AND IMPLEMENTATION SCHEDULE

The timeline and implementation schedule is determined by:

- The training schedule established each year for MTA employees; and
- The solicitation and project award notices each year.

MTA has established a representative training schedule for each year and is similar to the table below:

Date	Training Type
April	Erosion and Sediment Control (ESC) and Stormwater Pollution Prevention for
	highway maintenance Supervisors and Foremen
May - June	Spill Prevention Control and Countermeasures Plan (SPCC), Stormwater and
	Erosion and Sediment Control (ESC) for MTA maintenance and engineering
	employees.
October	Spill Prevention Control and Countermeasures Plan (SPCC) and Stormwater for
	Fare Collections

The training sessions are designed to meet the goal of increasing awareness, as well as encouraging utilization of targeted BMPs to reduce stormwater runoff and potential impacts. In addition to these training sessions, there may be supplemental training sessions as needed and/or new information posters about stormwater BMPs posted at MTA facilities. Newsletters including stormwater information may also be sent each year to employees.

For contractors, MTA's requirement to have an OSRP certified by DEP's NPS Program ensures that the contractor is aware of stormwater related issues. However, in Permit Year 2, MTA will begin distributing this Stormwater Awareness Plan to contractors.

4.3 **RESPONSIBLE PARTY**

The primary responsible party at MTA is the Environmental Services Coordinator, John Branscom. The Environmental Services Coordinator may also rely on the following:

- MTA Supervisors, Foremen, Inspectors and/or other personnel to inform MTA employees and contractors of the targeted BMPs to be utilized;
- An environmental consulting firm, such as GZA GeoEnvironmental, Inc, to ensure MTA's employees are trained as defined by the Plan; and
- A design engineering firm, such as HNTB, who administer construction contracts, to ensure the Plan is properly implemented by the contractors.

4.4 EVALUATION PROTOCOL

MTA training is documented with attendance sign-in sheets, exam scores, in-class workshops and evaluation forms. A training database is maintained with information gathered from employees during each training session.

<u>Process Indicators:</u> Assessment of the program execution will be included in the annual report. The following topics will be reported for MTA employees:

- 1. Number of employees that attended training; and
- 2. Average exam scores for attendees.

<u>Impact Indicators:</u> Gauging the achievement of goals and objectives of the program will be included in the annual report. These will be addressed by the following behavioral change questions:

- 1. Number or percentage of employees to identify the goals of MCM #1 correctly;
- 2. Number or percentage of employees to identify source(s) of storm water pollution;
- 3. Number or percentage of employees to identify and differentiate between structural and non-structural BMPs; and
- 4. Number or percentage of employees to demonstrate an applied knowledge of BMP-specific information.

Process and impact indicators for contractors will be tracked by documenting the preconstruction meetings when this Plan and the Targeted BMP Adoption Plan are provided to each contractor and the contractor, in turn, provides MTA with the certification for their OSRP for the project.

4.5 PLAN MODIFICATION

This Stormwater Awareness Plan may require modification if evaluation data shows that efforts are not effective. Should modifications be needed, the plan will be revised or a new plan will be developed.

Maine Turnpike Authority MS4 Targeted BMP Adoption Plan

Developing and implementing a Best Management Plan (BMP) Adoption Plan is a requirement of the Maine Department of Environmental Protection's (DEP's) General Permit for the Discharge of Stormwater from Maine Department of Transportation (MaineDOT) and Maine Turnpike Authority (MTA) Municipal Separate Storm Sewer Systems (MS4s). Since MTA is subject to this MS4 permit and its six Minimum Control Measures (MCMs), Part IV(H)(1)(a)(ii) requires MTA to conduct Public Education and Outreach (MCM #1) efforts that encourage "employees and contractors to utilize BMPs that minimize stormwater pollution."

1.0 PERMIT LANGUAGE

Part IV(H)(1) of the MS4 Permit establishes three goals for MCM #1 - Public Education and Outreach on Stormwater Impacts. These include the following:

- 1. To raise awareness that polluted stormwater runoff is one of the most significant sources of water quality problems for Maine's waters;
- 2. To motivate staff and contractors to use Best Management Practices (BMPs) which reduce polluted stormwater runoff; and
- 3. To reduce polluted stormwater runoff as a result of increased awareness and utilization of BMPs.

In addition to continuing outreach efforts from the previous MS4 Permit (e.g., 5-year cycle)¹, MTA must satisfy these three goals by encouraging employees and contractors to use BMPs that minimize stormwater pollution as part of this Targeted BMP Adoption Plan. The progress and effectiveness of the Plan and associated efforts must then be evaluated and included in each annual report submitted to Maine DEP in accordance with *Part IV(J)* of the MS4 Permit. As part of this evaluation, MTA must include an assessment of process indicators and impact indicators to evaluate efforts in meeting these goals. In the fifth annual report, the BMP Adoption Plan shall be reviewed fully and include analysis of the process and impact indicators.

Process indicators are related to the execution of the program, such as (1) percent or number of employees who attend a training session; or (2) completion of a particular action item (e.g., distributing posters to employee work place and/or contractor job site).

Impact indicators are related to the achievement of the goals and objectives of the program, such as (1) observable/measurable effects on behavior; or (2) percent or number of employees to describe sources of storm water pollution, proper spill response, or maintenance of a BMP.

¹ Public education and outreach efforts continued from the previous MS4 permit cycle include (but are not limited to) conducting annual stormwater pollution prevention/spill prevention control and countermeasures (SPCC) training to MTA maintenance and engineering employees, as well as other Measurable Goals that can be found in MTA's Stormwater Program Management Plan (SPMP) dated December 2008.

2.0 COVERAGE AREA

This plan has been developed for implementation by MTA to meet MS4 Permit requirements for Urbanized Areas (UAs) within MTA's right-of-way (ROW).

3.0 OBJECTIVE

The objective of this Targeted BMP Adoption Plan is to educate MTA's employees and contractors to use BMPs which reduce polluted stormwater runoff within UA.

The goal of the BMP Adoption Plan is to target BMPs in the MaineDOT BMP Manual to be utilized by employees and contractors that minimize stormwater pollution during construction activities, such as:

- (1) Installing silt fence prior to land disturbance; and
- (2) Ensuring that hay mulch is applied to soil at the end of each work day.

For MTA employees, focus will also be given to targeting BMPs relevant to transportation-related maintenance and good housekeeping activities, such as:

- (1) Regular sweeping of the mainline and peripheral facilities;
- (2) Annual catch basin clean-outs and sediment removal;
- (3) As needed ditch cleaning and repair;
- (4) On-going culvert maintenance and litter removal.

Contractors are also encouraged to utilize BMPs in accordance with standard construction contract language (e.g., Special Provision 656), as well as the MaineDOT BMP Manual.

4.0 MESSAGE

The message MTA will strive to impart on employees and contractors will relate to the impacts their activities have on stormwater runoff and the importance of BMPs. The message statement is:

"Implementing appropriate BMPs, as described in MaineDOT's Stormwater BMPs Manual, to all MTA related activities will help to minimize stormwater pollutants introduced to Maine's waterbodies."

4.1 OUTREACH TOOL(S) AND DISTRIBUTION

Targeted BMPs are included in the MaineDOT BMP Manual that is available at each MTA maintenance facility and referenced in standard contract language for contractors.

MTA has established or will rely on a number of outreach tools including the following:

- Existing stormwater training programs
 - For MTA employees, the internal training program will be evaluated annually (and updated, as needed) to include storm water topics in order to assess process and impact indicators; and

- For contractors, MTA continues to require an On-Site Responsible Party (OSRP) certified by DEP's NPS Training Program to be knowledgeable in erosion prevention and sedimentation control.
- Existing standard contract language
 - Requires contractors to maintain a certified OSRP on-site who has authority to implement BMPs appropriately; and
 - Specifies that contractors must utilize MaineDOT's BMP Manual, as well as other BMPs, to ensure construction site runoff is minimized.
- Stormwater information packages to raise awareness and encourage utilization of targeted BMPs
 - For MTA employees, information will be provided during annual and supplemental training sessions. Informational packages may also be provided via MTA's newsletters and memos posted to employee bulletin boards, as well as through employee meetings, including quarterly Environmental Health & Safety Committee meetings.
 - For contractors, MTA will continue to include contractual requirements provided in the standard contract language that establishes the anticipated expectations for performance and payment. This Target BMP Adoption Plan will also be provided to contractors prior to starting work (e.g., at Pre-Construction meetings).

4.2 TIMELINE AND IMPLEMENTATION SCHEDULE

The timeline and implementation schedule is determined by:

- The training schedule established each year for MTA employees; and
- The solicitation and project award notices each year.

MTA has established a representative training schedule for each year and is similar to the table below.

Date	Training Type
April	Erosion and Sediment Control (ESC) and Stormwater Pollution
	Prevention for Highway Maintenance Supervisors and Foremen
May - June	Spill Prevention Control and Countermeasures Plan (SPCC), Stormwater
-	and Erosion and Sediment Control (ESC) for MTA maintenance and
	engineering employees.

In addition to the training sessions above, there may be supplemental training sessions as needed and/or new information posters about stormwater BMPs posted at MTA facilities. Newsletters including stormwater information may also be sent each year to employees.

For contractors, targeted BMPs are already being implemented in accordance with contract language and the MaineDOT BMP Manual. However, in Permit Year 2, MTA will begin distributing this Targeted BMP Adoption Plan to contractors.

4.3 **RESPONSIBLE PARTY**

The primary responsible party at MTA is the Environmental Services Coordinator, John Branscom. The Environmental Services Coordinator may also rely on the following:

- MTA Supervisors, Foremen, Inspectors and/or other personnel to inform MTA employees and contractors of the targeted BMPs to be utilized;
- An environmental consulting firm, such as GZA GeoEnvironmental, Inc, to ensure MTA's employees are trained as defined by the Plan; and
- A design engineering firm, such as HNTB, who administer construction contracts, to ensure the Plan is properly implemented by the contractors.

5.0 EVALUATION PROTOCOL

MTA training is documented with attendance sign-in sheets, exam scores, in-class workshops and evaluation forms. A training database is maintained with information gathered from employees during each training session.

<u>Process Indicators:</u> Assessment of the program execution will be included in the annual report. The following topics will be reported for MTA employees:

- 1. Number of employees that attended training; and
- 2. Average exam scores for attendees.

<u>Impact Indicators:</u> Gauging the achievement of goals and objectives of the program will be included in the annual report. These will be addressed by the following behavioral change questions:

- 1. Number or percentage of employees to identify the goals of MCM #1 correctly;
- 2. Number or percentage of employees to identify source(s) of storm water pollution;
- 3. Number or percentage of employees to identify and differentiate between structural and non-structural BMPs; and
- 4. Number or percentage of employees to demonstrate an applied knowledge of BMP-specific information.

Process and impact indicators for contractors will be tracked and evaluated based on daily and/or weekly inspections conducted on-site.

6.0 PLAN MODIFICATION

This Targeted BMP Adoption Plan may require modification if evaluation data shows that efforts are not effective. Should modifications be needed, the plan will be revised or a new plan will be developed.

Maine Turnpike Authority Highway Maintenance Facilities

EMERGENCY CONTACT LIST GRAY HIGHWAY MAINTENANCE FACILITY

EMERGENCY COORDINATORS

Discoverer shall contact one of the following in the order presented

	9	
Primary Emergency Response	Gary Montague,	Office: (207) 657-5867
Coordinator	Highway Maintenance	Cell phone: (207) 838-6826
	Supervisor	Pager: (207) 759-8503
First Alternate Emergency Response	Andy Perry,	Office: (207) 582-6350
Coordinator	Highway Division Manager	Cell phone: (207) 831-5813
		Pager: (207) 759-9721
Second Alternate Emergency Response	Wes Jackson,	Office: (207) 871-7771 ext. 113
Coordinator	Director of Highway &	Cell phone: (207) 831-5811
	Equipment Maintenance	Pager: (207) 750-2748

OTHER MTA CONTACTS

Discoverer or EC shall contact each of the following as soon as possible

MTA Communications Center	(207) 871-7771 ext.4
Arlo Pike, Safety Coordinator	(207) 871-7771 ext. 358; cell: 831-8225
John Branscom, Environmental Services Coordinator	(207) 871-7771 ext 359 cell: 671-3487 pg 471-0881

OTHER AGENCIES EMERGENCY CONTACT

(EMERGENCY DIAL 911 – other number for reference, if needed)

Gray Fire Department	911 or (207) 657-3931
Maine State Police	(800) 482-0730
Maine Department of Environmental Protection	
Spill Hotline	(800) 482-0777
Central Office	(207) 287-7688
Maine Emergency Management Agency (MEMA)	(207) 287-4080
Maine State Emergency Response Commission	(800) 452-4464
Centers for Disease Control	(800) 311-3435
National Response Center	(800) 424-8802
EPA Region 1	(617) 223-7265 (24 hours)

SPILL RESPONSE CONTRACTORS

EC will contact if spill recovery and/or cleanup assistance is required Petroleum/Fuel Suppliers: No. 2 Fuel Oil Union Oil Co

No. 2 Fuel Oil: Union Oil Co. Propane: Downeast Energy Motor & Lubricating Oils: Maine Lubrication Services	(207) 799-1521 (207) 799-5585 (207) 772-6513
Clean Harbors Environmental Services	(207) 799-8111 -
Environmental Projects, Inc.	(207) 786-7390
ENPRO Services, Inc.	(207) 799-0850

When a spill strikes......



1. Contact Site Emergency Coordinator

If not present when the spill is initially observed the Emergency Coordinator or back-up Coordinator should be immediately contacted. The Coordinator shall then direct actions at the site relative to the spill.

2. Assess the risk:



From the moment a spill occurs and throughout the response, determine the risks that may affect human health, the environment, and property. Always put safety FIRST. If possible, identify the spilled material, its source, and determine how much was spilled. Identify potential receptors (drains, etc). Determine if spill is minor, "Incidental" or "Non-incidental" report immediately to MTA Communication Center. Com Center will contact emergency response agencies. Consider need to evacuate area where spill has occurred.



3. Extinguish all sources of ignition

226.346

Assess potential fire hazards. Extinguish or remove sources of flame or spark.



4. Select personal protective equipment (PPE):

If spill is "Incidental" and will be cleaned up by site personnel, choose the appropriate PPE to safely respond to the spill. Consult Material Safety Data Sheets (MSDS) and literature from chemical and PPE manufacturers for the best recommendations. If you are uncertain of the danger and the material is unknown, allow outside response agencies to respond to the incident.

5. Confine the spill / protect receptors:

SPEED COUNTS! Limit the spill area by blocking, diverting, or confining the spill. Use contained absorbents including the Socks, Booms and Mats found in spill kits. Stop the flow of the liquid before it has a chance to contaminate a water source. Spill kits are designed to facilitate a quick, effective response.



6. Stop the source:

After the spill is confined, stop the source of the spill. This may simply involve turning a container upright, or plugging a leak from a damaged drum or container. Transfer liquids from the damaged container to an appropriate new one.



7. Evaluate the incident and implement cleanup:

Once the spill is confined and the leak has been stopped, it is time to reassess the incident and develop a plan of action for implementing the spill cleanup. Spills are commonly absorbed. Pillows, mat pads, and absorbent can be used to absorb the remainder of the spill. Simply place the pillows and pads throughout the spill area. Once the absorbents are saturated with solvent, etc., they may be considered hazardous waste and should be disposed of as such. Oil soaked absorbents should be double bagged and shipped to an incinerator. Contact ME DEP or ME Dept of Public Safety to report the spill (if hasn't already been reported by the Communication Center).



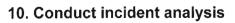
8. Decontaminate:

Decontaminate the site, personnel, and equipment by removing or neutralizing the hazardous materials that have accumulated during the spill. This may involve removing and disposing of contaminated media, such as soil, that was exposed during spill incident.



9. Complete required reports

Complete all notifications and paperwork required by local, state, and federal guidelines for reporting spill incidents. Failure to do so can result in penalties. Coordinate with the MTA's Environmental Services Coordinator.



The Environmental Services Coordinator will conduct an incident analysis and develop plans to prevent recurrence.

SPILL REPORT FORM

Maine Turnpike Authority - Gray Maintenance Facility Mile 63.3 Southbound (Route 115/202)

Gray, Maine 04039

INCIDENT DESCRIPTION
Is The Spill Reportable? Yes No Location Where Occurred:
Date Began: Time Began: Date Ended:
Spill/Release onto or into: (<i>check all that apply</i>) Air Ground Water Material Spilled/Released:
Extremely Hazardous Substance (EHS) Involved? Yes No Amounts Spilled/Released: Amounts Recovered: Source and Cause of the Discharge:
Is more spillage possible? Yes No If yes, amount: Description of All Affected Media (<i>include weather conditions</i>):
What resources are at risk? (check all that apply)
Public Safety Public Water or Well Private Water or Well Atmosphere
Land or Ground Open Water Surface Drainage Storm Sewer Sanitary Sewer Vapors in Building Other (specify):
Damages or Injuries Caused by Discharge:
Is an Evacuation necessary?

SPILL REPORT FORM

Maine Turnpike Authority - Gray Maintenance Facility Mile 63.3 Southbound (Route 115/202) Gray, Maine 04039

NOTIFICATIONS ((To be made if spill is re	portable)		
AGENCY	PHONE NUMBER	CONTACT NAME	DATE/ TIME	REPORTING CRITERIA
Gray Fire Department	911 or 657-3931			If aid is needed to evacuate area
Maine State Police/State Emergency Response Commission (SERC)	1-800-482-0730			If aid is needed to evacuate or respond to spill
Maine Department of I	Environmental Protection			If spill is >5 gal.
SPILL HOTLINE Central Office	1-800-482-0777 287-7688			or visible sheen is present on surface water
Maine Emergency Management Agency (MEMA)	287-4080			If aid is needed to evacuate or respond to spill
National Response Center (NRC)	1-800-424-8802			If visible sheen is present on surface water
ОТНІ	ER EMERGENCY TELEP	HONE NUMBERS (for re	eference, if needed):	
Environmental Pro	tection Agency, Region 1		1-800-424-8802	
	nvironmental Services		1-207-799-8111	
	ntal Projects, Inc.		1-207-786-7390	
	Services, Inc.		1-207-799-0850	
	Center, Portland, ME		1-207-662-0111	
	Control Center		1-800-222-1222	
DOCUMENT INS	STRUCTIONS GIVEN BY	EACH AGENCY NOTIF	TED: (attach sheets o	as necessary)
PREPARER OF SPILL	REPORT:			
(printed name)	(signature)	(date)	
CONTRACTOR SITE	SUPERVISOR:			
(printed name)	(signature)	(date)	
FACILITY OPERATO	<u>R:</u>			
(printed name)	(signature)	(date)	

NOTE: In the event of a spill, Table 4 of this Plan should be updated; a copy of this Spill Report must be retained in Appendix D. A BMP Incident and Corrective Actions Report (see Appendix F-2) may also need to be completed and retained as part of this Plan.

APPENDIX F ROUTINE FACILITY INSPECTION REPORTS

INSTRUCTIONS FOR MTA'S HIGHWAY MAINTENANCE FACILITY'S SPCC INSPECTION PROGRAM:

MONTHLY

1. Complete inspection items #1 through #5 on Appendix F - Inspection Checklist (If any issues present during inspection, complete Appendix F-2 - BMP/PM Incident and Corrective Action Report).

2. Inventory Spill Equipment using pages 6 through 9 of Inspection Checklist.

3. Submit completed **Inspection Checklist** (and any **Corrective Action Reports**, if necessary) to the Environmental Services Coordinator for review and certification.

4. Maintain copies of the completed **Inspection Checklists** in the facility's environmental file located in the Foreman's office.

QUARTERLY

 In addition to the Monthly procedures listed above, complete inspection items #6 through #18 on Appendix F - SPCC/SWPPP Inspection Checklist (If any issues present during inspection, complete Appendix F-2 - BMP/PM Incident and Corrective Action Report).

2. Inventory Spill Equipment using pages 6 through 9 of Inspection Checklist.

3. Submit completed **Inspection Checklist** (and any **Corrective Action Reports**, if necessary) to the Environmental Services Coordinator for review and certification.

4. Maintain copies of the completed **Inspection Checklists** in the facility's environmental file located in the Foreman's office.

APPENDIX F SPCC/SWPPP INSPECTION CHECKLIST		
Date: Inspection Completed By: Wet or Dry Weather:		
POLLUTANTS ENTERING DRAINAGE SYSTEMS		
Is there any evidence of pollutants entering the storm water conveyance systems from the following areas?		
SOURCE #/ AREA INSPECTED / INSPECTION ITEMS – REGULATORY PROGRAM FREQUENCY	YES / NO (Check Box) ¹	
1. No. 2 Fuel Oil / Underground storage tank (UST) Western side of Building #2 (Paint/Body Shop) - SWPPP SPCC		
- Post a sign at the fill port that warns the driver to disconnect the filling hose and inspect the vehicle for leakage before departure.	Yes No	1
- Fill port is flush-mounted on the paved driveway and securely capped.	Yes No	
- Work areas are maintained in clean and orderly condition.	Yes No No	
- Inspections of the UST fill port area and surrounding ground surfaces confirm the absence of spills or leaks.	Yes No	
- A high level alarm system (audible and visual) is provided at the fill port to ensure proper filling of the UST.	Yes No	1
2. Virgin Petroleum Products / Motor oil, Hydr/Trans fluids, Lubricants, Rust Preventive Bulk storage (ASTs) within Bldg #3 (3-Bay garage); 55-gallon drums and other misc. containers located in Bldgs #2 and #6 - SPCC	, 1	1
- Work areas are maintained in clean and orderly condition.	Yes No	
- Areas where petroleum products are stored are inspected for evidence of spill or other pollutants discharged or contacting storm water as part of the facility's inspection program.	Yes No	
- All containers are properly and plainly labeled.	Yes No	
- All containers are maintained in good condition, compatible with its contents and stored in doors on appropriate secondary containment monthly pallets.	Yes No	
- Spill response equipment (see Table 3) is located proximate to petroleum storage areas and is available for use during an accidental release.	Yes No No	
3. Loading/Unloading Areas / No. 2 fuel unloaded at Bldg #2 (Paint/Body Shop) into UST. Holding tank (UST) at Bldg #3 (3-bay garage) cleaned out periodically - SWPPP SPCC		
- Loading/unloading areas are maintained in clean and orderly condition.	Yes No	1
- Loading/unloading areas are inspected for evidence of spills or other pollutants discrhaged or contacting storm water as part of the facility's routine inspection program (and also prior to delivery truck departure).	Yes No],]

(1) If the answer is "No" to any of the inspection items, identify the specific conditions observed for each source on the reverse side of this page, and initiate corrective actions. Document corrective actions using the "BMP INCIDENT AND CORRECTIVE ACTION REPORT."

Maine Turnpike Authority Maintenance Facility

MAINE

Gray	Gray, Maine		
APPENDIX F SPCC/SWPPP INSPECTION CHECKLIST			
Date: Inspection Completed By: Wet or I	Wet or Dry Weather:		
POLLUTANTS ENTERING DRAINAGE SYSTEMS			
Is there any evidence of pollutants entering the storm water conveyance systems from the following areas?			
SOURCE #/ AREA INSPECTED / INSPECTION ITEMS – REGULATORY PROGRAM	INSPECTION FREQUENCY	YES / NO (Check Box) ¹	NO 30x) ¹
4. Used Oil / Two 55-gallon drums located in Building 3 (3-Bay garage/Vehicle Maintenance Area) - SWPPP SPCC			
- Spill response equipment (see Table 3) is located proximate to waste oil generation and storage area and is available for use during and accidental release.	Monthly	Yes	No
- Areas where waste oil is generated, accumulated, and/or stored are inspected for evidence of spills or other pollutants contacting storm water.	Monthly	Yes	No
- All containers are properly and plainly labeled.	Monthly	Yes	No
- All containers are maintained in good condition, compatible with its contents and stored indoors on appropriate secondary containment.	Monthly	Yes	No
5. Machinery with oil resevoirs / Storage of three machines with oil resevoirs in Building 7 (4-Bay Garage) - SWPPP SPCC		1]
- Spill response equipment (see Table 3) is located proximate to machinery storage area and is available for use during and accidental release and includes catch basin drain mats.	Monthly	Yes	No
- Machinery storage areas are inspected on a regular basis for evidence of spills, leaks, or pollutants that may have the potential to contact storm water.	Monthly	Yes 🔲	No
- Machinery storage areas are maintained in a clean and orderly condition.	Monthly	Yes	No
 Antifreeze / Virgin and spent antifreeze Stored within Bldg #3 (if spent antifreeze is characterized as hazardous waste, this spent antifreeze is stored in HazWaste Storage Bldg) SWPPP HazWaste 	rage Bldg) -	l	
- All containers are properly and plainly labeled.	Quarterly	Yes	No
- Spill response equipment (see Table 3) is located proximate to antifreeze storage and is available for use during an accidental release.	Quarterly	Yes	No
- Work areas are maintained in clean and orderly condition.	Quarterly	Yes	ov
- All containers are maintained in good condition, compatible with its contents and stored in doors on appropriate secondary containment pallets.	Quarterly	Yes	°Z
 Areas where antifreeze is stored are inspected for evidence of spills or other pollutants discharged or contacting storm water (Note: hazardous waste storage areas require daily inspections). 	Quarterly	Yes	No

Maine Turnpike Authority Maintenance Facility

MAINE

(1) If the answer is "No" to any of the inspection items, identify the specific conditions observed for each source on the reverse side of this page, and initiate corrective actions. Document corrective actions using the "BMP INCIDENT AND CORRECTIVE ACTION REPORT."

MANE	Maine Turnpike Authority Maintenance Facility Gray, Maine	Maintenance Facility
APPENDIX F SPCC/SWPPP INSPECTION CHECKLIST		
Date: Inspection Completed By:	Wet or Dry Weather:	
POLLUTANTS ENTERING DRAINAGE SYSTEMS		
Is there any evidence of pollutants entering the storm water conveyance systems from the following areas?		
SOURCE #/ AREA INSPECTED / INSPECTION ITEMS – REGULATORY PROGRAM	INSPECTION FREQUENCY	YES / NO (Check Box) ¹
7. Paint and paint by-products / Vehicle paint and paint thinner Bulk storage within Bldg #2 (Paint/Body Shop); small paint cabinet in Bldg #6 (8-bay) for touch-up paint storage - SWPPP HazWaste	PPP HazWaste	
- Work areas are maintained in clean and orderly condition.	Quarterly	Yes
 Areas where paint and paint by-products are used are inspected for evidence of spills or other pollutants discharged or contacting storm water as part of the facility's regular inspection program (Note: haz, waste storage areas require daily inspections). 	Quarterly	Yes No
- Spill response equipment (see Table 3) is located proximate to painting operations and is available for use during an accidental release.	Quarterly	Yes No
- All containers are maintained in good condition, compatible with its contents and stored in doors on appropriate secondary containment pallets.	Quarterly	Yes No
- All containers are properly and plainly labeled.	Quarterly	Yes No
8. Sandpiles (Indoor Storage) / Sand Stockpiled within Bldg #10 (Sand/Salt Storage) - SWPPP		
- The area surrounding indoor sand stockpiles is inspected for evidence of spills or other pollutants contacting storm water as part of the facility's quarterly storm water inspection program.	Quarterly	Yes No
- Work areas are maintained in clean and orderly condition.	Quarterly	Yes No
9. Sandpiles (Outdoor Storage) / Sand and Gravel Stockpiles Northeastern corner of the facility, behind Bldg #6 (8-bay garage) - SWPPP		
- Work areas are maintained in clean and orderly condition.	Quarterly	Yes No
- Sand piles are inspected for evidence of spills or other pollutants contacting stormwater, as well as erosion, as part of the facility's quarterly storm water inspection program.	Quarterly	Yes No
10. Salt Piles (Indoor Storage) / Salt Stockpiled within Bldg #1 (Salt Shed) - SWPPP		
- Work areas are maintained in clean and orderly condition.	Quarterly	Yes No
- Salt piles are inspected for evidence of spills or pollutants, such salt, potentially contacting storm water as part of the facility's quarterly storm water inpection program.	Quarterly	Yes No
(1) If the answer is "No" to any of the inspection items, identify the specific conditions observed for each source on the reverse side of this page, and initiate corrective actions. Document	this page, and initiate corrective ac	ctions. Document

hage (1) If the answer is "No" to any of the inspection iterins, identity the spectific contractions of corrective actions using the "BMP INCIDENT AND CORRECTIVE ACTION REPORT."

Aaine Tump FURNPIKE Gray, Maine Gray, Maine	Maine Tumpike Authority Maintenance Facility Gray, Maine	Maintenance I	acility
APPENDIX F SPCC/SWPPP INSPECTION CHECKLIST			
Date: Inspection Completed By: Wet or Dr	Wet or Dry Weather:		
POLLUTANTS ENTERING DRAINAGE SYSTEMS			
Is there any evidence of pollutants entering the storm water conveyance systems from the following areas?			
SOURCE #/ AREA INSPECTED / INSPECTION ITEMS – REGULATORY PROGRAM	INSPECTION FREQUENCY	YES / NO (Check Box) ¹	VO ¹ (xos
11. Outdoor Materials and Equipment Storage / Signs, guardrails, arrow and message board trailers, plows, salt racks, tires, etc. stored outdoors around yard - SWPPP	ed outdoors		
- Outdoor storage areas are maintained in clean and orderly condition.	Quarterly	Yes	No
- Areas of outdoor material and equipment storage are inspected for evidence for evidence of spills or pollutants contacting storm water as part of the facility's quarterly storm water inspection program.	Quarterly	Yes) Z
12. Calcium Chloride (CaCl) Deicing Solution / Liquid CaCl Deicing Solution Tank located outside beside Bldg #1 (Salt Shed) - SWPPP			
- Work areas are maintained in clean and orderly condition.	Quarterly	Yes	No
 This tank and surrounding area is inspected for evidence of spills or other pollutants discharged or contacting storm water as part of the facility's quarterly storm water inspection program. 	Quarterly	Yes	N v
13. Outdoor Storage of Scrap Materials/Waste Debris / Rubber, wood, metal and concrete debris Stockpiled outdoors in the northern portion of GMF behind the 4- and 8-bay garages - SWPPP			
- Outdoor storage areas are maintained in clean and orderly condition.	Quarterly	Yes	No
 Areas where outdoor storage of scrap materials and waste debris is accumulated and/or stored are inpsected for evidence of spills or other pollutants discharged or contacting storm water as part of the facility's routine inspection program 14. Municipal Solid Waste (MSW) / Municipal solid waste dumpster Located behind Bldg #6 (8-bay garage) - SWPPP 	Quarterly	Yes	<mark>گ</mark>
- The MSW container and the surroudning area are maintained in clean and orderly condition.	Quarterly	Yes	No
- MSW containers are inspected for evidence of spills or other pollutants discharged or contacting storm water as part of the facility's regular inspection program.	Quarterly	Yes	No
15. Vehicle Parking Awaiting Maintenance / Vehicles (e.g., trucks) and equipment (e.g., tractor) parked around yard outside - SWPPP	Ь		
- Confine the storage of leaky or leak-prone vehicles/equipment awaiting maintenance to deisgnated areas. At GMF, leaky/leak-prone vehicles are serviced indoors immediately. Vehicles/equipment parked outside awaiting maintenance are inspected regularly.	Quarterly	Yes	D V V
- Areas where vehicle/equipment parking occurs are maintained in clean and orderly condition.	Quarterly	Yes	No

(1) If the answer is "No" to any of the inspection items, identify the specific conditions observed for each source on the reverse side of this page, and initiate corrective actions. Document corrective actions using the "BMP INCIDENT AND CORRECTIVE ACTION REPORT."

Page 4 of 9

Maine Turnpike Authority Maintenance Facility

Gray, Maine

٦٢

٦٢

٦ſ

APPENDIX F SPCC/SWPPP INSPECTION CHECKLIST			
Date: Inspection Completed By: Weather:	y Weather:		
POLLUTANTS ENTERING DRAINAGE SYSTEMS			
Is there any evidence of pollutants entering the storm water conveyance systems from the following areas?			
SOURCE # / AREA INSPECTED / INSPECTION ITEMS – REGULATORY PROGRAM	INSPECTION FREQUENCY	YES / NO (Check Box) ¹	NO Box) ¹
15. Vehicle Parking Awaiting Maintenance / Vehicles (e.g., trucks) and equipment (e.g., tractor) parked around yard outside - SWPPP	d		
 Areas where vehicles/equipment are parked awaiting maintenance/repair are inpsected for evidnece of spills or other pollutants discharged or contacting storm water as part of the facility's routine inspection program. 	Quarterly	Yes	No
 Vehicle and Equipment Maintenance / Vehicle and Equipment Maintenance Primarily performed within Bldg #3 (3-bay garage); some other routine maintenance (fluids top off, vehicle washing, etc.) in Bldgs #6 and #7 - SWPPP SPCC 	s #6 and #7 -		
 Vehicle and equipment maintenance areas are inspected on a regular basis for evidence of spills, leaks or pollutants that may have the potential to contact storm water. 	Quarterly	Yes	No
- Work areas are maintained in clean and orderly condition.	Quarterly	Yes	No
- Areas where vehicle and equipment maintenance, repair and/or washing occur are inspected for evidence of spills or other pollutants dicharged to or contacting storm water as part of the facility's routine inspection program.	Quarterly	Yes	No
17. Significant Dust or Particulate / Sand and Gravel piles/unpaved areas, sand and bead blasting of snow plows and associated equipment Located in northern portion of GMF - SWPPP	oment		
 Areas susceptible to erosion are inspected as part of the facility's regular inspection program. Inspection in this area includes identifying any evidence of erosion or evidence of spills or pollutants discharged or contacting storm water. 	Quarterly	Yes	No
18. Authorized Non-Storm Water Discharge / Air condition condensate Two window-mount AC units in office area of Bldg #3 (3-bay garage) - SWPPP			
- Areas where air conditioning condensate may be discharged are inspected as part of the facility's routine inspection program.	Quarterly	Yes	No
19. Vehicle Washing Area / Vehicle rinsing outdoors (washing performed within garage plumbed to holding tank) / Rinse water runs off to vegetated strip or catch basin; washwater collected in holding tank - SWPPP	off to		
- Vehicle rinse area maintained in clean and orderly condition.	Quarterly	Yes	No
- Excessive sediments, sand and gravel are swept and removed from area on a regular basis.	Quarterly	Yes	No
 Designated vehicle wash and rinse areas are inspected on a regular basis for evidence of spills, leaks, or other pollutants discharged or contacting stormwater as part of the facility's regular inspection program (including excessive sand and sediment). 	Quarterly	Yes	No

(1) If the answer is "No" to any of the inspection items, identify the specific conditions observed for each source on the reverse side of this page, and initiate corrective actions. Document corrective actions using the "BMP INCIDENT AND CORRECTIVE ACTION REPORT."

Iduan	Maine Turnpike Authority Maintenance Facility Gray, Maine
APPENDIX F SPCC/SWPPP INSPECTION CHECKLIST	
Date: Inspection Completed By:	Wet or Dry Weather:
POLLUTANTS ENTERING DRAINAGE SYSTEMS	
Is there any evidence of pollutants entering the storm water conveyance systems from the following areas?	
SOURCE #/ AREA INSPECTED / INSPECTION ITEMS - REGULATORY PROGRAM	INSPECTION YES / NO FREQUENCY (Check Box) ¹
SPILL EQUIPMENT USED AT THIS FACIL/ITY: (If Tamper Device is present, no further inspection is required) Spill Kit-02 Spill Kit-01 Location: Building #2 (Paint/Body Shop)	Spill Kit-03 Location: Building #2 (Paint/Body Shop)
Contents: Present? Contents: Present?	Contents: Present?
proof labels Y N Pillows (4) Y N - Spark proof Y N gloves Y N proof Y N ploves Y N proof Y N ploves Y N ploves Y N proof Y N ploves Y N nover-pack Y N ks (14) Y N	orbent pads Y
(1) If the answer is "No" to any of the inspection items, identify the specific conditions observed for each source on the reverse side of this page, and initiate corrective actions. Document corrective actions using the "BMP INCIDENT AND CORRECTIVE ACTION REPORT."	side of this page, and initiate corrective actions. Document
Project No. 25500.31 Task 4 Printed May 14, 2009 at 2:09 PM	Pane 6 of 9

Copyright 2008 - GZA GeoEnvironmental, Inc.

	Identification	Maine Turnpike Authority Maintenance Facility Gray, Maine	acility
	APPENDIX F SPCC/SWPPP INSPECTION CHECKLIST		
Date: Inspection	Inspection Completed By:	Wet or Dry Weather:	
POLLUTANTS ENTERING DRAINAGE SYSTEMS	E SYSTEMS		
Is there any evidence of pollutants entering	Is there any evidence of pollutants entering the storm water conveyance systems from the following areas?		
SOURCE # / AREA INSPECTED / INSPECTION ITEM	SPECTION ITEMS – REGULATORY PROGRAM	INSPECTION YES / NO FREQUENCY (Check Box) ¹	0) 0)
Spill Kit-04	Spill Kit-05		
Location: Duilding #3 (3-04) galage) Contents: Present?	Contents: Present?	Location. Dutiduity #3 (3-Day gatage) Contents:	
> 3	Box of Spill Magic Y	sorbent pads Y	
Sorbent Pillows (4) Y N Sorbent Pillows (4) Y N			
Rubber gloves Y N			
Rags Y N			
ļÕ			
Emergency Response Y N			
30 gallon overpack Y N			
0' Socks (4) Y N N			
Spill Kit-07	Spill Kit-08	Spill Kit-09	
Location: Building #3 (3-Bay Garage) Contents: Present?	Location: Building #6 (8-bay garage) Contents: Present?	<i>Location:</i> Building #6 (8-bay garage) <i>Contents:</i>	
Acid Spill Kit Y 🚺 N	Box of Spill Magic Y N	ill Kit Y	
	Box of sorbent pads Y		
(1) If the answer is "No" to any of the inspection ite corrective actions using the "BMP INCIDENT AND	(1) If the answer is "No" to any of the inspection items, identify the specific conditions observed for each source on the reverse side of this page, and initiate corrective actions. Document corrective actions using the "BMP INCIDENT AND CORRECTIVE ACTION REPORT."	side of this page, and initiate corrective actions. Documen	nt
Project No. 25500.31 Task 4 Printed May 14, 2009 at 2:09 PM	Coovright 2008 - GZA GeoEnvironmental. Inc.		Page 7 of 9

Copyright 2008 - GZA GeoEnvironmental, Inc.

Page 7 of 9

MAINE Maine Turnpike Authority Maintenance Facility Gray, Maine	LIST	Wet or Dry Weather:			INSPECTION YES / NO FREQUENCY (Check Box) ¹	Spill Kit-12	Location: Emergency Electrical Generator Ruilding	gunning	Pres	1 amper Proof tabets Y N (6)	Sorbent Wiper Pads Y N	-	PIG Mat Pads (24) Y N	se		ך ק	48" Socks (5) Y N	35 gallon overpack Y N	drum 10' Socks (14) Y N	1				reverse side of this pade, and initiate corrective actions. Document
	APPENDIX F SPCC/SWPPP INSPECTION CHECKLIST	Inspection Completed By:	SYSTEMS	Is there any evidence of pollutants entering the storm water conveyance systems from the following areas?	SOURCE # / AREA INSPECTED / INSPECTION ITEMS – REGULATORY PROGRAM	Spill Kit-11	Building #7 (4-bay	Contents: Present?	Acid Spill Kit Y N											Spill Kit-14	Location: Building #10 (Sand Storage Shed)	Contents: Present?	Box of sorbent pads Y	(1) If the answer is "No" to any of the inspection items, identify the specific conditions observed for each source on the reverse side of this page, and initiate corrective actions. Document
		Date: Inspection C	POLLUTANTS ENTERING DRAINAGE SYSTEMS	Is there any evidence of pollutants entering the	SOURCE # / AREA INSPECTED / INSP	Spill Kit-10	uilding #7 (4-bay	Contents: Present?	Shovels - Spark proof Y 🔲 N 🛄	Push Brooms Y N	Box of Spill Magic Y N	Box of sorbent pads Y N								Spill Kit-13	Location: Building #1 (Salt Shed)	Contents: Present?	Box of sorbent pads Y N	 If the answer is "No" to any of the inspection item:

Copyright 2008 - GZA GeoEnvironmental, Inc.

Project No. 25500.31 Task 4 Printed May 14, 2009 at 2:09 PM

Page 8 of 9

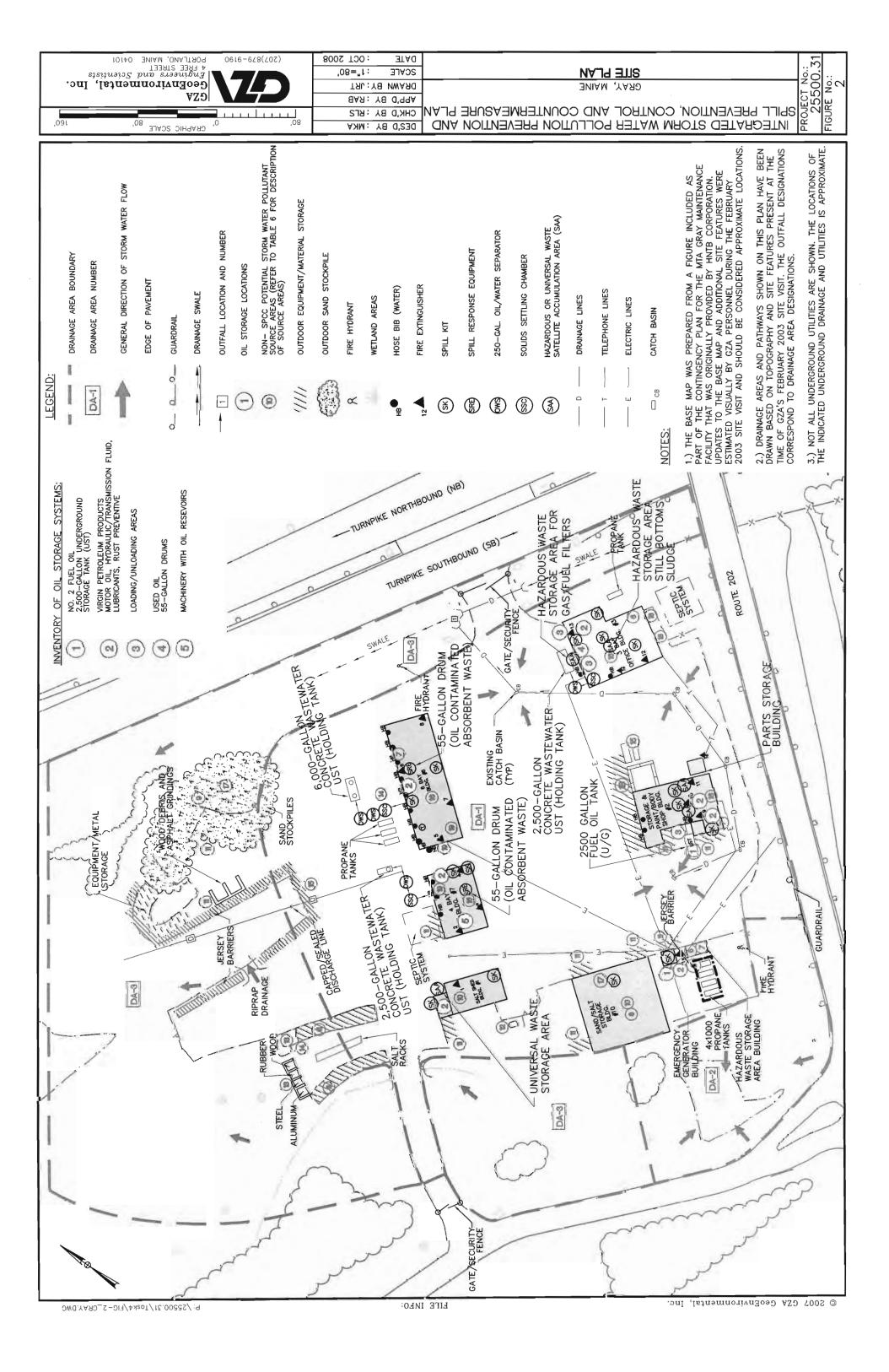
	<u> </u>		1	<u>ار</u>			
Maintenance Facility				YES / NO (Check Box) ¹	e that qualified personnel onsible for gathering the omitting false information,		actions. Document
Maine Turnpike Authority Maintenance Facility Gray, Maine		Wet or Dry Weather:		INSPECTION FREQUENCY	th a system designed to assur or those persons directly resp are significant penalties for sub	Date:	page, and initiate corrective a
TURNPIKE	F DN CHECKLIST	We		lowing areas? GRAM	were prepared under my direction or supervision in accordance with a system designed to assure that qualified personnel on my inquiry of the person or persons who manage the system, or those persons directly responsible for gathering the ge and belief, true, accurate, and complete. I am aware that there are significant penalties for submitting false information, the possibility of fine and imprisonment for knowing violations.		source on the reverse side of this
	APPENDIX F SPCC/SWPPP INSPECTION CHECKLIST			/eyance systems from the fol S – REGULATORY PRO	chments were prepared under my direction or supervision in accordance d. Based on my inquiry of the person or persons who manage the syste knowledge and belief, true, accurate, and complete. I am aware that the including the possibility of fine and imprisonment for knowing violations.	;	c conditions observed for each N REPORT."
		Inspection Completed By:	POLLUTANTS ENTERING DRAINAGE SYSTEMS	Is there any evidence of pollutants entering the storm water conveyance systems from the following areas? SOURCE # / AREA INSPECTED / INSPECTION ITEMS – REGULATORY PROGRAM	I certify under penalty of law that this document and all attachments were prepared under my direction or supervision in accordance with a system designed to assure that qualified personnel properly gathered and evaluated the information submitted. Based on my inquiry of the person or persons who manage the system, or those persons directly responsible for gathering the information submitted is, to the best of my knowledge and belief, true, accurate, and complete. I am aware that there are significant penalties for submitting false information, the information submitted is, to the best of my knowledge and belief, true, accurate, and complete. I am aware that there are significant penalties for submitting false information.	Reviewed by (John Branscom, Environmental Services Coordinator):	(1) If the answer is "No" to any of the inspection items, identify the specific conditions observed for each source on the reverse side of this page, and initiate corrective actions. Document corrective actions using the "BMP INCIDENT AND CORRECTIVE ACTION REPORT."
		Date:	POLLUTANTS ENTER	Is there any evidence of I SOURCE # / AREA IN	I certify under penalty of law properly gathered and eve information, the information	Reviewed by (John Bran:	 If the answer is "No" to any corrective actions using the "Bi

Project No. 25500.31 Task 4 Printed May 14, 2009 at 2:09 PM

Copyright 2008 - GZA GeoEnvironmental, Inc.

APPENDIX F-2 BMP/PM INCIDENT AND CORRECTIVE ACTION REPORT

Instructions:	This worksheet is to be completed when evidence of pollutants entering the storm water system or ineffective BMPs/PMs are identified. When complete, this report should be attached to the activity record that initiated this corrective action.
Report Initiate	ed by: Monthly SPCC Inspection Quarterly Stormwater Inspection Other
Date:	Time: Potential Pollutant Source Number (if applicable):
Report Complet	ted by:
1. Observati	ons:
	onal BMPs/Pms appropriate? If any changes are necessary including repair or maintenance, describe change needed
	Change/Activity Date Completed
I certify under pena	Ity of law that this document and all attachments were prepared under my sion in accordance with a system designed to assure that qualified personnel Reviewed By:
properly gathered a	nd evaluated the information submitted. Based on my inquiry of the person or Authorized Signature the system or those persons directly responsible for gathering the information. Authorized Signature
the information sub I am aware that the	mitted is, to the best of my knowledge and belief, true, accurate, and complete. Date: Te are significant penalties for submitting false information, including the nd imprisonment for knowing violations.





ATTACHMENT B

LOGS OF PUBLIC MEETINGS, NOTICES & OTHER EVENTS

ATTACHMENT B - MEETING LOGS MTA MS4 Annual Progress Report

	Log 1 - Interlocal Stormwater Group Meetings MT	A has Attended
		A has Attended
Date	Activity Attended and Location	Persons Attended
5/21/2009	Westbrook Housing Authority Conf. Rm.	J.P.
3/19/2009	Westbrook Housing Authority Conf. Rm.	J.B. & R.S.
2/19/2009	Westbrook Housing Authority Conf. Rm.	R.S.
1/15/2009	Westbrook Housing Authority Conf. Rm.	R.S., J.B.
11/20/2008	Westbrook Housing Authority Conf. Rm.	R.S., J.B.
10/15/2008	Westbrook Housing Authority Conf. Rm.	R.S.
9/25/2008	Westbrook Housing Authority Conf. Rm.	R.S.
9/18/2008	Westbrook Housing Authority Conf. Rm.	R.S.
7/17/2008	Westbrook Housing Authority Conf. Rm.	R.S.
6/19/2008	Westbrook Housing Authority Conf. Rm.	R.S.
5/15/2008	South Portland Library	J.B., R.S.
3/20/2008	Westbrook Housing Authority Conf. Rm.	J.B., R.S.
2/20/2008	Westbrook Housing Authority Conf. Rm.	R.S.
1/31/2008	Westbrook Housing Authority Conf. Rm.	R.S.
1/31/2008	Westbrook Housing Authority Conf. Rm.	J.B
6/21/2007	Westbrook Housing Authority conf. Rm.	J.B.
5/2/2007	Westbrook Housing Authority conf. Rm	J.B.
2/8/2007	Westbrook Housing Authority conf. Rm	R.S.
12/21/2007	Westbrook Housing Authority conf. Rm	R.S.
10/26/2006	Westbrook Housing Authority conf. Rm	R.S.
	,	R.S.
9/21/2006	Westbrook Housing Authority conf. Rm	
7/12/2006	Westbrook Housing Authority conf. Rm	R.S.
5/18/2006	Westbrook Housing Authority conf. Rm	R.S.
3/16/2006	Wesbrook Housing Authority conf. Rm	R.S.
1/19/2006	Westbrook Housing Authority conf. Rm	R.S.
7/21/2005	Westbrook Housing Authority conf. Rm.	A.G.
5/19/2005	Westbrook Housing Authority Conf. Rm.	A.G.
4/21/2005	Westbrook Housing Authority Conf. Rm.	A.G.
3/17/2005	Westbrook Housing Authority Conf. Rm.	A.G.
2/17/2005	Westbrook Housing Authority Conf. Rm.	A.G.
	Westbrook Housing Authority Conf. Rm.	J.B.
	Westbrook Housing Authority Conf. Rm.	J.B.
	Westbrook Housing Authority Conf. Rm.	J.B.
9/22/2004	MEDEP, 312 Canco Road, Portland	A.G.
8/11/2004	Westbrook Housing Authority conf. Rm.	J.B
7/15/2004	Westbrook Housing Authority conf. Rm.	A.G.
6/22/2004	Westbrook Housing Authority Conf Rm.	J.B
5/20/2004	Westbrook Housing Authority Conf Rm.	A.G.
4/15/2004	Westbrook Housing Authority Conf Rm.	J.B.
3/18/2004	Westbrook Housing Authority Conf Rm.	J.B
2/23/2004	Westbrook Housing Authority Conf Rm.	J.B
1/22/2004	Westbrook Housing Authority Conf Rm.	J.B & S.N
	ME ANG Armory, South Portland	J.B & S.N & R.S & A.G
	ME ANG Armory, South Portland	S.N
9/4/2003	ME ANG Armory, South Portland	S.N
8/7/2003	ME ANG Armory, South Portland	J.B & S.N & R.S & A.G
7/10/2003	ME ANG Armory, South Portland	J.B & S.N & R.S
6/3/2003	ME ANG Armory, South Portland	J.B & S.N & R.S
5/15/2003	ME ANG Armory, South Portland	J.B & S.N & R.S
5/1/2003	ME ANG Armory, South Portland	J.B & S.N & R.S

	Log 1 - Interlocal Stormwater Group Meetings M	TA has Attended
Date	Activity Attended and Location	Persons Attended
3/26/2003	Barron Center, Portland	A.G.
2/26/2003	ME ANG Armory, South Portland	J.B & S.N
1/29/2003	ME ANG Armory, South Portland	J.B & S.N
1/8/2003	ME ANG Armory, South Portland	S.N
12/6/2002	ME ANG Armory, South Portland	J.B & S.N
11/14/2002	ME ANG Armory, South Portland	J.B & S.N
10/23/2002	ME ANG Armory, South Portland	J.B & S.N
LEGEND:		
A.G (Amy G	race) - MTA Environmental Safety Specialist	
J.B. (John E	Branscom) - MTA Environmental Service Coordinator	
R.S. (Robyn	Saunders) - GZA, Inc., Representing MTA	
	fer Pisani), - GZA, Inc. Representing MTA	
S.N. (Sharo	n Newman) - Preti & Flaherty, LLC. Representing MTA	1

Log 2 - Other Stormwater Meetings and Events MTA has Attended

Date	Activity Attended and Location	Persons Attended
9/3/2009	Mtg at MTA with MaineDOT to discuss Long Creek PLA	R.H. & P.N. & J.A. & R.S.
8/27/2009	Mtg at Fairchild Semiconductor to discuss Long Creek PLA	J.A. & R.S. & P.N.
8/13/2009 8/12/2009 8/5/2009 8/5/2009 7/31/2009 7/16/2009	Mtg at MTA with MaineDOT to discuss Long Creek Mtg at PWD to discuss Long Creek PLA Mtg at PWD to discuss Long Creek PLA Mtg at MTA with MaineDOT to discuss Long Creek Mtg at Sable Oaks to discuss Long Creek PLA MTA Supervisors Mtg to discuss Post-Construction	J.A. & S.T. & R.S. & P.N. & R.H. & T.K. J.A. & R.S. & P.N. & R.H. JA & JB & RS & RP & RH JA & JB & RS & RP & RH RS & TK & RP RS & JB & WJ & BW & Foremen
7/15/2009 7/9/2009	requirements DEP Public Meeting on Long Creek GP Mtg at PWD to discuss Long Creek PLA	JA & JB & RS RS & JA
7/6/2009	In-house meeting to discuss Post-Construction requirements	RS & ST & PM & SL & BW
6/24/2009	Conf call w/MaineDOT re Long Creek permitting requirements	RS & SN & JB & PN & RH & RP
6/16/2009 6/11/2009	Conf call w/DEP, MaineDOT and CCSWCD Mtg at PWD for Long Creek Landowners	JB & SN & RS & ST & TLP & DW JB & SN & RS
6/9/2009	Mtg at DEP to discuss Long Creek stormwater requirements	JB & JA & ST & RS & SN & JD & DW
5/28/2009	Public Meeting for Town Councilors of Long Creek watershed	SN & RS & RH
5/24/2009 4/16/2009	Site walk of MTA property in Long Creek w/DEP Facilitated meeting at MM 23.2 Branch Brook Tour at Retention Basins (Wells/Kennebunk Water District)	JB & RS & JD J.B. & Southern Maine Source Water Protection & Collaboration Workshop
4/16/2009	MTA Supervisors Mtg to discuss annual MS4 IDDE inspections at Crosby Maintenance - refresher training on CB/Ofs Insp. & Cleaning	RS & JB & WJ & BW & Foremen
4/16/2009 4/14/2009	MTA Board Meeting (address Long Creek) Mtg at DEP to discuss Long Creek stormwater requirements	JA & PM & ST JB & SN & RS & ST & JA & DW & JD
4/3/2009	MTA Supervisors Meeting to review Ch 500/MOA and BMP requirements	JB & RS & WJ & BW & Foremen
3/31/2009	In-house MTA meeting to review contract language and BMPs	JB & RS & ST & RD
3/27/2009 3/25/2009	Long Creek Steering Committee Meeting at PWD DEP Meeting re: Long Creek watershed	SN & TLP SN & RS & JB & DW & TLP
3/18/2009	Long Creek Monitoring Committee Meeting	RS & PN & JD & DW & TLP
2/27/2009	In-house meeting to review draft MS4 Awareness and BMP Adoption Plans	JB & RS
2/11/2009	In-house meeting to review stormwater BMPs in Long Creek	JB & RS & SN & PM & ST & RD
1/30/2009	Long Creek Steering Committee Meeting at PWD	SN & JB & RS & DW & TLP
1/22/2009	Long Creek Stakeholders Meeting	JB & SN & RS & DW & TLP
12/18/2009	Long Creek Steering Committee Meeting	JB & RS & SN & DW & TLP
12/16/2008	Annual Environmental Briefing to MTA Authority BD.	J.B. & MTA Executive Mgm't & Auth. BD.
12/8/2008	M&O Committee Meeting	RS & PN & RH & DW & JD & TLP
11/21/2008 11/20/2008	Long Creek M&O Committee meeting Supervisors Meeting to review IDDE MGs	RS & JB & SN & PN & JD & DW & TLP JB & RS & WJ & BW & Foremen
11/19/2008	accomplished/to be accomplished In-house MTA meeting to review draft SPMP and MGs	JB & RS & SN & PM & ST & RD
11/5/2008	Mtg at MaineDOT w/DEP to discuss Long Creek and MEPDES MOA	JB & RS & SN & PN & RH & DW & DL & JD
10/29/2008	Conf call w/MaineDOT to discuss stormwater BMPs	JB & SN & RS & PN & RH

Log 2 - Other Stormwater Meetings and Events MTA has Attended

Date	Activity Attended and Location	Persons Attended
10/21/2008	Long Creek M&O Committee Meeting	JB & SN & RS & PN & RH & DW & TLP
9/17/2008	Long Creek M&O Committee Meeting	JB & SN & RS & PN & RH & DW & TLP
9/3/2008	Mtg at MaineDOT: Long Creek transportation	JB & RS & PN & RH
0/0/2000	infrastructure committee	
8/14/2008	Long Creek M&O Committee Meeting	JB & SN & RS
8/8/2008	Conf call w/DEP re UIS watershed prioritization	SN & RS & DL
8/6/2008	Mtg at MaineDOT: Long Creek transportation	JB & SN & RS & PN & RH
	infrastructure committee	
7/9/2008	Long Creek Technical Advisory Committee Meeting	JB & SN & RS & PN & RH & DW & TLP
6/24/2008	Hart Brook "DRAFT" Water Management Plan Meeting -	R.S., J.B.
	Lewiston/Auburn	
6/24/2008	Stormwater Seminar - Lorman Ed. Services - Portland	J.B., R.S., S.N. & R.H
6/12/2008	Stormwater Utility Workshop - Portland Water District	R.S., S.N.
5/7/2008	Long Creek Watershed Management Meeting (Sable	R.S., J.B.
	Oaks, S. Portland)	
5/2/2008	Long Creek Watershed Steering Committee Meeting	R.S., J.B.
4/20/2000	(Sable Oaks, S. Portland) IBTTA Conference - Presentation on Stormwater BMPs -	J.B. ,W.J., S.T.,
4/28/2008	Florida	J.D., W.J., S.I.,
4/25/2008	Long Creek Models & Outreach Committee(Fairchild, S.	J.B., S.N.
4/25/2008	Portland)	5.D., 5.N.
4/9/2008	Site Walk With Zak Henderson along Long Creek on	J.B.
4/9/2000	MTA Property	5.D.
3/4/2008	Long Creek Steering Committee Meeting (S.Portland	R.S.; J.B.
0/4/2000	West Side Fire Station)	
1/10/2008	Long Creek TAC Meeting(DEP,Portland)	J.B.
11/13/2007	Long Creek TAC Meeting(Sable Oaks,Portland)	J.B.
6/21/2007	Stormwater Seminar	J.B. & R.S.
6/20/2007	Long Creek Watershed Management Meeting	R.S., J.B.
0/20/2001	(Convening Committee Meeting)	
6/11/2007	MOA Revision Meeting with DEP and DOT	R.S, S.N, S.T., J.B, W.F
5/22/2007	Long Creek Watershed Management Meeting	R.S., J.B.
	(Preliminary Meeting)	
5/16/2007	DEP Stormwater Training for Public Works Facilities	M.A.
5/7/2007	Hart Brook Watershed Management Plan (Stakeholders	R.S.
	Workshop)	
4/30/2007	MOA Revision Meeting with DEP and DOT	R.S., S.N., S.T., R.D., W.F.
4/5/2007	Hart Brook Watershed Management Plan (Public	R.S.
	Meeting)	
3/15/2007	MOA Revision Meeting with DEP and DOT	R.S., S.N., S.T., R.D., W.F.
12/20/2006	MOA Revision Meeting with DEP and DOT	R.S., S.N., S.T., R.D., W.F.
6/15/2006	Chapter 500 Stakeholders Meeting	R.S. and S.N.
6/2/2006	MOA Revision Meeting with DEP and DOT	R.S., S.N., S.T., R.D., W.F.
5/30/2006	MOA Revision Meeting with DEP and DOT	R.S., S.N., S.T., R.D., W.F.
5/16/2006	MOA Revision Meeting with DEP and DOT	R.S., S.N., S.T., R.D., W.F.
5/3/2006	MOA Revision Meeting with DEP and DOT	R.S., S.N., S.T., R.D., W.F.
4/13/2006	DEP NPS Training for inspectors to control construction site runoff	R.S.
3/30/2006	Maine Chamber of Commerce Environmental Policy	R.S.
3/30/2000	Meeting	1.0.
3/7/2006	Annual MOA Meeting with DEP and DOT	R.S., S.N., S.T., R.D.
4/25/2005	Conference L.I.D. Stormwater BMP's-Civic Ctr, Augusta,	J.B. & S.T. & B.F.
	ME.	
4/8/2005	Mtg w/Scott Lachance on Year 2 Mapping and Inventory	J.B. & S.L.
4/7/2005	Mar w/074 to discuss Veen 0 Decement	
4/7/2005	Mtg w/GZA to discuss Year 2 Progress Report	J.B. & R.S. & P.S.
10/21/2004	A.S.C.E. Meeting/Dinner: Low Impact Development	J.B. & P.M. & S.T. & B.F. & S.W.

Log 2 - Other Stormwater Meetings and Events MTA has Attended

Date	Activity Attended and Location	Persons Attended
8/24/2004	W.H. Shurtleff Erosion, Sediment & Stormwater Seminar Portland	, J.B. & B.T. & A.P. & B.W. & B.F.
4/6/2004	IDDE Workshop, MEDEP, PWD, Portland	J.B. & S.L. & P.S. & W.F.
11/19/2003	State Wide, DEP Educational Media Comp. Auburn	J.B & S.N & R.G
11/3-11/5/2003	Facilitated at Intl.Cold Climate SW Conf.	J.B
10/28/2003	Mtg w/ Mark Curtin, HNTB ref. SW Mapping & Invt	J.B
9/24/2003	In House Mtg on SWMP - Annex	J.B & S.L & S.T
9/11/2003	Getting-In-Step Wrk Shop, Augusta	R.S
9/10/2003	Interprogress review mtg at Annex	P.M & J.B &S.T & WJ & BW & JA & CR
8/13/2003	In House Mtg SWPII interprogress review, Annex	J.B & R.S & S.N
6/19/2003	Mtg with EER, Inc on SWPII, ref. Sabattus MSA & MTA	R.S & A.G
5/29/2003	Assist Software Trng- MENG Armory	R.S & A.G & J.B & S.N
5/6/2003	APWA - Case Studies in SWPII, Portland Pub. Works	A.G & R.S & J.B
5/2/2003	In House SWPII & Car Fire Accident MTG	J.B & R.S & C.R & B.W
4/10/2003	In House Mtg SWPII, Annex	S.N & J.B & P.M
4/4/2003	In House Mtg SWPII, Annex	S.N & J.B & P.M
3/20/2003	Assist Software Trng- SWPII, Augusta	A.G & R.S
3/10/2003	In House Mtg - SWPII, Pat Bnoid Plan	R.S & S.N & J.B
3/6/2003	In House No I Mtg- SWPII	R.S & J.B & A.G
1/30/2003	In House Mtg with Peter M.	JB & P.M
1/21/2003	Public Notice of Gen. Permit - Barron Ctr, PTLD	J.B
1/21/2003	Brighton Ctr, PTLD	J.B & S.N & W.J
11/19/2002	MTA/MDOT SW PII - DOT HQ Winthrop	C.O & S.N & J.B
10/18/2002	MDEP/MTA/MDOT Interlocal Gp Mtg, Augusta	J.B &D.L &S.N & J.E
10/10/2002	P & F Office with DOT	C.O & P.N & S.N & J.B
6/27/2002	Mtg at MDEP w/MDOT & MTA Non Traditonal	J.B & S.N & C.O & P.N & D.L
6/21/2002	Mtg at DOT to begin SW drafting - MDOT HQ	P.N & C.O & J.B

LEGEND:

AG	Amy Grace	MTA Environmental Specialist/Training Coordinator
JB	John Branscom	MTA Environmental Services Coordinator
RS	Robyn Saunders	GZA GeoEnvironmental, Inc. Representating MTA
SN	Sharon Newman	Preti & Flaherty, LLC. Representing MTA
PM	Peter Merfeld	MTA Chief Operations Officer
SL	Scott Lachance	MTA Right-Of-Way Specialist
ST	Steve Tartre	MTA Director, Engineer and Building Maintenance
		MTA Deputy Director, Engineering and Building
BF	Bill Franklin	Maintenance
WJ	Wes Jackson	MTA Director, Highway and Equipment Maintenance
		MTA Deputy Director, Highway and Equipment
BW	Bill Wells	Maintenance
JA	Jon Arey	MTA Staff Attorney
RD	Bob Driscoll	HNTB
PN	Peter Newkirk	Maine DOT
RH	Ryan Hodgman	Maine DOT
СО	Chris Olson	Maine DOT
ΤK	Toni Kimmerle	Maine DOT
RP	Rhonda Poirier	Maine DOT
DL	David Ladd	Maine DEP
DW	Don Witherill	Maine DEP
JD	Jeff Dennis	Maine DEP
TLP	Tamara Lee Pinard	Cumberland County Soil & Water Conservation District (CCSWCD)



ATTACHMENT C

UPDATED IDDE FIELD SHEETS

DIRECTIONS: Indicate "YES" or "NO" for any of the information collected.

MPDES Permit Part IV(D) 3. Illicit Discharge and Elimination (IDDE).	Indicate "YES" or	"NO" for any of	the information collected.						
Each permittee must develop, implement and enforce a program to detect and eliminate illicit discharges and non-stormwater discharges, as definied in 06-096CMR521(9)(b)(2),	IF "YES	IF "YES" is correct, please describe your observations as follows:							
except as provided in Part IV(D)3(c) of this permit into any small MS4.	POSSIBLE DESCRIPTIONS FOR EACH CATEGORY								
	ODOR	COLOR	FLOATABLES	VISCOSITY					
MTA's SWMP states that MTA shall	Petroleum	Grey	Algae/scum	Low, if like water					
"Utilize regularly scheduled catch basin cleaning to detect possible illicit discharges by visually assessing the contents for the following: unusual color or odor, excessive oil, foam or scum, viscosity,	Rancid/Sour	Black	Foam/suds	High, if like oil or molasses					
or other suspicious characteristics."	Sewage/Septic	Brown	Oil/sheen						
	Organic	Green	Garbage/debris	ABNORMAL VEGETATIO					
Note: This form is to be completed in its entirety each permit year per Maine Department of Environmental Services.	Other	Other	Sewage	Excessive growth					
	None	Clear	Other	Stressed/dry/discolored					
DATA COLLECTED FOR PERMIT YEAR #									

	JULY TO JUNE			_		A AS PAR I CLEANC	COLLECT DATA AS PART OF ANNUAL INSPECTIONS										Indicate amount of sediments observed, if >50% of catchment, must be cleaned out						
DATE	СВ		B LOCATIO	ON	TOWN	ASSOCIATED	ODOR		LOR	FLOATABLE		ISCOSITY	DEPOSITS	SOR	ABNOR		DAMAGE	TYP	E OF	SUSPECTED	CLEANED	NEEDS	INITIALS OF INSPECTOR AND ANY COMMENTS
OF	IDENTIFIER		earest Mile			OUTFALL	(If Yes, describe)	, ,		(If Yes, descri	/	es, describe)	STAININ		VEGETA		es, describe)		OW		OUT	CLEANING	include other suspicious characteristics and/or any damage observed (USE THE BACK OF PAGE IF NECESSARY)
CLEANOUT			: 41.77 NB/Med	Í Í			CB OF	CB	OF	CB O	F Ci	B OF	СВ	OF	CB	OF C	B OF	CB	OF	DISCHARGE	Yes/No	Yes/No	any damage observed (USE THE BACK OF PAGE IF NECESSARY)
		Median	Median		5 Auburn	OF8888																	
	CB8836	Median	Median		2 Auburn	OF8842																	
	CB8848			Exit 75	Auburn	OF8865							$\ $										
	CB8849			Exit 75	Auburn	OF8865						\rightarrow					\rightarrow	-	\sim				
	CB8850			Exit 75	Auburn	OF8865		-	\frown	-		$- \frown$		\frown		\frown	-		\sim	s			
		Median	Median		3 Auburn	OF8887				-		\rightarrow					\rightarrow		\sim				
		Median	Median		5 Auburn	OF8879		>	\bigcirc	$-\epsilon$	\geq	\rightarrow	 ──	\supset		\Rightarrow	\rightarrow	>	\Leftrightarrow				
	CB8886	Median	Median	75.6	6 Auburn	OF8886	$\vdash \bigcirc$	>	\bigcirc	$-\epsilon$	\geq	\rightarrow	 ── <	\Rightarrow	<	\Rightarrow	\rightarrow	>	\Leftrightarrow	>			
	CB8885	Median	Median	78.5	5 Auburn	OF8885			\frown					\sim					\sim				
	CB8884	Median	Median	78.55	5 Auburn	OF8885		-					┨───┼─										
	CB8871	SB	Shoulder	78.7	7 Auburn	OF8880																	
	CB8873	SB	Median	78.7	7 Auburn	OF8881						~~					~~		\sim				
	CB8875	Median	Median	78.7	7 Auburn	OF8881			\sim	-	\geq	\rightarrow		\rightarrow		\rightarrow	\rightarrow		$\mathrel{\mathrel{\check{\frown}}}$				
	CB8874	Median	Median	78.7	7 Auburn	OF8881			\succ		\leq			\times		\times			\succ				
	CB8872	NB	Median	78.7	7 Auburn	OF8881																	
	CB8870	NB	Shoulder	78.7	7 Auburn	OF8881																	
	CB8878	SB	Shoulder	78	B Lewiston	OF8883																	
	CB8879	SB	Median	79	e Lewiston	OF8883																	
	CB8877	NB	Median	79	9 Lewiston	OF8883																	
	CB8876	NB	Shoulder	79	9 Lewiston	OF8882			\times		<	\rightarrow		\times		\times	\rightarrow		\succ				
	CB8880	Median	Median	79	9 Lewiston	OF8883																	
	CB8881	Median	Median	79	9 Lewiston	OF8883																	
	CB0222	Median	Median	79.2	2 Lewiston	OF0152			$>\!$		\leq	\rightarrow		\times		\times	\rightarrow		\succ				
	CB8882	Median	Median	79.3	3 Lewiston**	OF8884																	
	CB8883	Median	Median	79.3	3 Lewiston**	OF8884																	
	CB0223	Median	Median	79.4	4 Lewiston**	OF0153																	
	CB0224	Median	Median	79.5	5 Lewiston**	OF0154																	
	CB0225	Median	Median	79.6	6 Lewiston**	OF0154																	
	CB0226	Median	Median	79.6	6 Lewiston**	OF0155																	
		Median	Median		7 Lewiston**	OF0156																	
		Median	Median		B Lewiston**	OF0156																	
		Median	Median		9 Lewiston**	OF0157																	
		Median	Median		1 Lewiston**	OF0158																	
																		1	1				
		Median	Median		2 Lewiston	OF0159							╢──┼─										
		SB	Exit		D Lewiston	OF0186			\searrow					\checkmark	┝──┝	\checkmark	\rightarrow		\searrow				
		SB	Exit		D Lewiston	OF0187	$\vdash \mathrel{\ltimes}$		\Join	-K	\geq	\rightarrow	╢──┝	>	<u> </u>	\Rightarrow	\rightarrow		\Leftrightarrow				
		NB	Shoulder		3 Lewiston	OF0161	$ \vdash \frown $		$ \ \ \ \ \ \ \ \ \ \ \ \ \ \ \ \ \ \ \$	-	\rightarrow	\rightarrow		\frown	\vdash	\frown	\rightarrow	┥──	\sim				
		NB	Median		3 Lewiston	OF0161	$ \vdash $		$ \land $		\rightarrow	\rightarrow	╉───┝		\vdash		+	+	K -				
	CB0232	Median	Median	80.3	3 Lewiston	OF0160 OF0161		J	\sim		\sim		」 レ	\sim		\sim		J	\checkmark	J			

COSITY

DEPOSITS Sediments (if more than half full, must be cleaned out)

n, if like oil or molasses

Petroleum Leaves **NORMAL VEGETATION** Iron staining (which is red-orange-brown discoloration of soils) Other None

DIRECTIONS: Indicate "YES" or "NO" for any of the information collected.

MPDES Permit Part IV(D) 3. Illicit Discharge and Elimination (IDDE).	Indicate "YES" or	"NO" for any of '	the information collected.						
Each permittee must develop, implement and enforce a program to detect and eliminate illicit discharges and non-stormwater discharges, as definied in 06-096CMR521(9)(b)(2),	IF "YES" is correct, please describe your observations as follows: POSSIBLE DESCRIPTIONS FOR EACH CATEGORY								
except as provided in Part IV(D)3(c) of this permit into any small MS4.									
	ODOR	COLOR	FLOATABLES	VISCOSITY					
MTA's SWMP states that MTA shall	Petroleum	Grey	Algae/scum	Low, if like water					
"Utilize regularly scheduled catch basin cleaning to detect possible illicit discharges by visually assessing the contents for the following: unusual color or odor, excessive oil, foam or scum, viscosity,	Rancid/Sour	Black	Foam/suds	High, if like oil or molasses					
or other suspicious characteristics."	Sewage/Septic	Brown	Oil/sheen						
	Organic	Green	Garbage/debris	ABNORMAL VEGETATIO					
Note: This form is to be completed in its entirety each permit year per Maine Department of Environmental Services.	Other	Other	Sewage	Excessive growth					
	None	Clear	Other	Stressed/dry/discolored					
DATA COLLECTED FOR PERMIT YEAR #									

JULY TO JUNE					_	COLLECT DATA AS PART OF CATCH BASIN CLEANOUT COLLECT DATA AS PART OF ANNUAL INSPECTIONS								Indicate amount of sediments observed, if >50% of catchment, mus be cleaned out								
DATE	СВ		CB LOCATIO		TOWN	ASSOCIATED		DOR	COLOR	FLOAT	TABLES	VISCOSITY		R ABNORM	L	DAMAGE		PE OF	SUSPECTED	CLEANED		INITIALS OF INSPECTOR AND ANY COMMENTS
OF CLEANOUT	IDENTIFIER		nearest Mile			OUTFALL			(If Yes, describe) CB OF							es, describe) B OF			ILLICIT DISCHARGE	OUT		include other suspicious characteristics and/or
CLEANOUT		(Examp					СВ	UF	CB OF	СБ	UF					b Ur	СБ	UF	DISCHARGE	Yes/No	res/inu	any damage observed (USE THE BACK OF PAGE IF NECESSARY)
	CB8854	SB	Median	80.3	Lewiston	OF0160							_				-					
	CB8853	SB	Shoulder	80.3	Lewiston	OF0160												\sim				
	CB0234	Median	Median	80.5	Lewiston	OF0162		\succ			\succ			\leq	\leq			\succ				
	CB0235	Median	Median	80.6	Lewiston	OF0163 OF8864																
	CB0236	Median	Median	80.7	Lewiston	OF0164																
	CB0237	Median	Median	80.8	Lewiston	OF0165																
	CB0238	Median	Median	80.95	Lewiston	OF0166																
	CB0239	Median	Median	81.3	Lewiston	OF0167																
	CB0244	NB	Shoulder	81.3	Lewiston	OF0169																
	CB0240	NB	Median	81.3	Lewiston	OF0169																
	CB0241	Median	Median	81.3	Lewiston	OF0169																
	CB0242	SB	Median	81.3	Lewiston	OF0169		\succ	\sim		\ge	\succ			<	\sim		\succ				
	CB0243	SB	Shoulder	81.3	Lewiston	OF0168		\succ	\sim		\ge	\succ		\triangleleft D	<	\times]	\succ				
	CB0245	Median	Median	81.6	Lewiston	OF0170																
	CB0246	Median	Median	81.7	Lewiston	OF0171																
	CB0247	Median	Median	81.7	Lewiston	OF0171																
	CB8856	Median	Median	81.95	Lewiston	OF8866																
	CB0248	Median	Median	82.1	Lewiston	OF0172																
	CB0249	Median	Median	82.2	Lewiston	OF0173																
	CB0250	Median	Median	82.3	Lewiston	OF0174		\times	\times		\times	\geq	$\langle \ \ \ \ \ \ \ \ \ \ \ \ \ \ \ \ \ \ \$	\triangleleft D	\triangleleft	\times]	\geq				
	CB0251	Median	Median	82.39	Lewiston	OF8877 OF8878		\times	\times		\times	\geq	$\langle \ \ \ \ \ \ \ \ \ \ \ \ \ \ \ \ \ \ \$	\triangleleft D	\triangleleft	\ge]	\geq				
	CB0252	Median	Median	82.5	Lewiston	OF0175		imes	\sim		\ge	\succ	$\langle \ \ \ \ \ \ \ \ \ \ \ \ \ \ \ \ \ \ \$	\triangleleft D	<	\times		\ge				
	CB0253	Median	Median	82.6	Lewiston	OF0176																
	CB0255	NB	Shoulder	82.7	Lewiston	OF0177																
	CB0254	NB	Median	82.7	Lewiston	OF0178																
	CB0256	Median	Median	82.7	Lewiston	OF0178																
	CB8868	SB	Median	82.7	Lewiston	OF0178		\succ	\sim		\succ	\succ	\triangleleft \triangleright	\triangleleft D	<	\sim]	\sim				
	CB0257	SB	Shoulder	82.7	Lewiston	OF0178																
	CB8867	Median	Median	82.75	Lewiston	OF8876		\times	\times		\times	\geq	$\langle \ \ \ \ \ \ \ \ \ \ \ \ \ \ \ \ \ \ \$	\triangleleft D	\triangleleft	\ge]	\geq				
	CB0258	Median	Median	82.8	Lewiston	OF0179		\succ	\sim		\ge	\succ		\triangleleft D	<	\times]	\succ				
	CB0259	Median	Median	82.9	Lewiston	OF0180		\succ	\sim		\ge	\succ			<	\sim	1	\succ				
	CB0260	Median	Median	83.2	Lewiston	OF0181																
	CB8857	N/A	N/A	BK Plaza	Lewiston	OF8867																
	CB8859	N/A	N/A	BK Plaza	Lewiston	OF8868																
	CB8858	N/A	N/A	BK Plaza	Lewiston	OF8868																
	CB8860	N/A	N/A	BK Plaza	Lewiston	OF8869		\geq			\ge				\leq	\geq		\geq				
	CB8846	N/A	N/A	BK Plaza	Lewiston	OF8869																
	CB0261	Median	Median	83.3	Lewiston	OF0182																

COSITY

DEPOSITS

n, if like oil or molasses

Sediments (if more than half full, must be cleaned out) Petroleum Leaves **NORMAL VEGETATION** Iron staining (which is red-orange-brown discoloration of soils) Other None

DIRECTIONS: Indicate "YES" or "NO" for any of the information collected.

MPDES Permit Part IV(D) 3. Illicit Discharge and Elimination (IDDE).	Indicate "YES" or	"NO" for any of	the information collected.							
Each permittee must develop, implement and enforce a program to detect and eliminate illicit discharges and non-stormwater discharges, as definied in 06-096CMR521(9)(b)(2),	IF "YES" is correct, please describe your observations as follows:									
except as provided in Part IV(D)3(c) of this permit into any small MS4.	POSSIBLE DES	CRIPTIONS FO	R EACH CATEGORY							
	ODOR	COLOR	FLOATABLES	VISCOSITY						
MTA's SWMP states that MTA shall	Petroleum	Grey	Algae/scum	Low, if like water						
"Utilize regularly scheduled catch basin cleaning to detect possible illicit discharges by visually assessing the contents for the following: unusual color or odor, excessive oil, foam or scum, viscosity,	Rancid/Sour	Black	Foam/suds	High, if like oil or molasse						
or other suspicious characteristics."	Sewage/Septic	Brown	Oil/sheen							
	Organic	Green	Garbage/debris	ABNORMAL VEGETATI						
Note: This form is to be completed in its entirety each permit year per Maine Department of Environmental Services.	Other	Other	Sewage	Excessive growth						
	None	Clear	Other	Stressed/dry/discolored						

	JULY		тс) JUNE		_		-	 CT DAT	-	-			C		A AS P SPECT	PART O IONS	F			
DATE OF CLEANOUT	CB IDENTIFIER	with ne	B LOCATION earest Mile M 41.77 NB/Med.	Marker	TOWN	ASSOCIATED OUTFALL	-	DOR describe) OF	 LOR describe) OF	FLOAT (If Yes, o CB	-	OSITY describe) OF	DEPOS STAI CB		 RMAL TATION OF		AGE describe) OF	TYPI FL CB	-	SUSPECTED ILLICIT DISCHARGE	CL
	CB0262	NB	Shoulder	83.4	Lewiston	OF0183															
	CB0263	NB	Median	83.4	Lewiston	OF0185															
	CB0264	Median	Median	83.4	Lewiston	OF0185		\succ	\succ		\succ	\times		\times	\succ		imes		\times		
	CB0265	SB	Median	83.4	Lewiston	OF0185															
	CB0266	SB	Shoulder	83.5	Lewiston	OF0185															
	CB0267	SB	Shoulder	83.5	Lewiston	OF0184															
	CB8866	Median	Median	83.6	Sabattus	OF8875															
	CB8865	Median	Median	83.7	Sabattus	OF8874															
	CB8864	Median	Median	83.8	Sabattus	OF8873															
	CB8863	Median	Median	84	Sabattus	OF8872															
	CB8862	Median	Median	84.2	Sabattus	OF8871															
	CB8861	Median	Median	84.3	Sabattus	OF8870															

** Dill/Hart Brook Watershed

DATA COLLECTED FOR PERMIT YEAR #

COSITY

, if like water

DEPOSITS

n, if like oil or molasses

Sediments (if more than half full, must be cleaned out) Petroleum Leaves **NORMAL VEGETATION** Iron staining (which is red-orange-brown discoloration of soils) Other None

Indicate amount of sediments observed, if >50% of catchment, must be cleaned out LEANED NEEDS INITIALS OF INSPECTOR AND ANY COMMENTS OUT CLEANING include other suspicious characteristics and/or Yes/No any damage observed (USE THE BACK OF PAGE IF NECESSARY) Yes/No

MPDES Permit Part IV(D) 3. Illicit Discharge and Elimination (IDDE). Each permittee must develop, implement and enforce a program to detect and eliminate illicit discharges and non-stormwater discharges, as definied in 06-096CMR521(9)(b)(2), except as provided in Part IV(D)3(c) of this permit into any small MS4.

MTA's SWMP states that MTA shall... "Utilize regularly scheduled catch basin cleaning to detect possible illicit discharges by visually assessing the contents for the following: unusual color or odor, excessive oil, foam or scum, viscosity, or other suspicious characteristics."

Г

NOTE: This form is to be completed in its entirety each permit year per Maine Department of Environmental Protection.

IF "YES'		nformation collected. lescribe your observations as CH CATEGORY	follows:	
ODOR	COLOR	FLOATABLES	VISCOSITY	DEPOSITS
Petroleum	Grey	Algae/scum	Low, if like water	Sediments (i
Rancid/Sour	Black	Foam/suds	High, if like oil or molasses	Petroleum
Sewage/Septic	Brown	Oil/sheen		Leaves
Organic	Green	Garbage/debris	ABNORMAL VEGETATION	Iron staining
Other	Other	Sewage	Excessive growth	Other
None	Clear	Other	Stressed/dry/discolored	None

DATA COLLECTED FOR PERMIT YEAR #_____

				-			COLLECT DATA AS PART OF)F			4	-7	Indicate amoun			
DATE OF	CB IDENTIFIER				TOWN	ASSOCIATED OUTFALL		DOR deseribe)				TABLES describe)		OSITY				ORMAL TATION		MAGE		PE OF LOW	SUSPECTED ILLICIT	CLEANED OUT	NEEDS CLEANING	INITIALS OF IN
CLEANOUT	IDENTIFIER		earest Mile 41.77 NB/Med			OUTFALL	CB	describe) OF	CB	, describe) OF	CB		CB	describe) OF	CB	OF	CB		CB	, describe) OF	CB		DISCHARGE	Yes/No	Yes/No	include other su any damage ob
																										1
	CB0117	NB	shoulder	41.03		OF0074 OF0079														-						-
	CB0121	Median	Median	41.21	Scarborough	OF0075&80																				-
	CB0122	Median	Median	41.3	Scarborough	OF0076&81				_																-
	CB0123	Median	Median	41.38	Scarborough	OF0077&82												\sim				\sim				-
	CB0124	NB	Shoulder	41.38	Ĭ	OF0077&82		\wedge		\wedge		\wedge		\wedge				\wedge		\wedge		\land				
	CB0125	NB	Shoulder	41.47	Scarborough	OF0078&83					_							\sim		\sim		\sim				
	CB0126	NB	Median	41.47	Scarborough	OF0078&83		\diamond		\diamond		\diamond		\Leftrightarrow		\diamond		\diamondsuit		\Leftrightarrow		\Leftrightarrow				-
	CB0127	Median	Median	41.47	Scarborough	OF0078&83		\diamond	-	\Leftrightarrow		\diamond	-	\Leftrightarrow		\bigtriangleup		\Leftrightarrow	,	\diamond	,	\Leftrightarrow				
	CB0128	SB	Median	41.47	Scarborough	OF0078&83		\nearrow		\sim		\nearrow		\nearrow		\nearrow		\nearrow		\nearrow		\sim				-
	CB0129	Median	Median	41.51	Scarborough	OF0079&84														-						
	CB0130	Median	Median	41.6	Scarborough	OF0085														-						
	CB0116	Median	Median	41.79	Scarborough	OF0086					_															
	CB0132	Median	median	41.77	Scarborough	OF0086		\succ		\succ	-	\succ		\nearrow		\nearrow		\succ		\succ		\succ				
	CB0115	Median	Median	41.89	Scarborough	OF0087																				
	CB0133	Median	median	41.87	Scarborough	OF0087		\times		\succ		\succ		\succ		\succ		\succ		\succ		\succ				
	CB0131	Median	Median	41.68	Scarborough	OF0088																				
	CB0134	SB	shoulder	41.47	Scarborough	OF0089														_						_
	CB0118	NB	shoulder	41.03	Scarborough	OF0090																				
	CB0119	Median	median	41.03	Scarborough	OF0090		\geq		\geq		\geq		>		$\left \right>$		\bowtie		\geq		\bowtie				
	CB0120	SB	Median	41.03	Scarborough	OF0090		\times		\times		\times		\times		\times		\succ		>		\times				
	CB0135	SB	Shoulder	41.03	Scarborough	OF0135																				
	CB0300	Median	Median	44.3	South Portland**	OF0204																				
	CB0301	Exit 45 sb	Median	44.9	South Portland**	OF0205																				_
	CB0302	Exit 45 sb	Median	44.9	South Portland**	OF0206														_						
	CB0303	Exit 45 sb	Median	44.9	South Portland**	OF0207														_						_
	CB0304	Exit 45 sb	Median	44.9	South Portland**	OF0208																				
	CB0305	EB	Shoulder	44.9	South Portland**	OF0209																				
	CB0306	EB	Median	44.9	South Portland**	OF0209		\geq		\geq		\geq		$\mathrel{>}$		\sim		\bowtie		$\left \right>$		\bowtie				
	CB0307	WB	Shoulder	44.9	South Portland**	OF0209		\sim	-	\sim		\sim				\sim		$\mathrel{>}$,	\sim	,	$\mathrel{>}$				
	CB0308	EB	Shoulder	44.9	South Portland**	OF0209		\succ		\succ		\succ		\nearrow		\times		\succ		\succ		\nearrow				
	CB0309	EB	Shoulder	44.9	South Portland**	OF0210																				
	CB0310	WB	Median	44.9	South Portland**	OF0211																				
	CB0311	Median	Median	44.9	South Portland**	OF0211		\Leftrightarrow		\Leftrightarrow		\Leftrightarrow		\Leftrightarrow		$\langle \rangle$		\Leftrightarrow		\Leftrightarrow		\Leftrightarrow				<u> </u>
	CB0312	EB	Median	44.9	South Portland**	OF0211		\nearrow	-	\sim		\nearrow		\nearrow		\nearrow		\nearrow		\sim	-	\sim				-
	CB0313	Median	Median	44.9	South Portland**						-							\sim				\searrow				-
	CB0314	Median	Median	44.9	South Portland**			\nearrow		\nearrow		\nearrow		\nearrow		\nearrow		\nearrow		\nearrow		\nearrow				-
	CB0315	WB	Shoulder	44.9	South Portland**					_																-
	CB0316		Shoulder	44.9	South Portland**																				+	
	CB0275	NB	Shoulder		South Portland**									\searrow				\searrow				\searrow			+	
	CB0276	NB	Median	45.0	South Portland**			\bigcirc		\Leftrightarrow		\bigcirc		\Leftrightarrow		\bigcirc		\Leftrightarrow		\bigcirc		\Leftrightarrow			+	
	CB0277	Median	Median	45.0	South Portland**			\bigcirc	-	\Leftrightarrow	▶	\bigcirc		\bigcirc		\bigcirc		\Leftrightarrow		\bigcirc		\bigcirc			+	<u> </u>
	CB0278	SB	Median	45.0	South Portland**			\frown	-	\frown		\frown		\frown		\frown		\frown		\frown		\frown			+	<u> </u>
	CB0274	SB	Shoulder	45.1	South Portland**					+				$\left - \right $		+						+			+	<u> </u>
	CB0279	Median	Median	45.2	South Portland**	OF0191		1		1		1	1					1							<u> </u>	<u> </u>

Sediments (if more than half full, must be cleaned out)

Iron staining (which is red-orange-brown discoloration of soils)

amount of sediments observed, if >50% of catchment, mus be cleaned out
OF INSPECTOR AND ANY COMMENTS ther suspicious characteristics and/or
age observed (USE THE BACK OF PAGE IF NECESSARY)

MPDES Permit Part IV(D) 3. Illicit Discharge and Elimination (IDDE). Each permittee must develop, implement and enforce a program to detect and eliminate illicit discharges and non-stormwater discharges, as definied in 06-096CMR521(9)(b)(2), except as provided in Part IV(D)3(c) of this permit into any small MS4.

MTA's SWMP states that MTA shall... "Utilize regularly scheduled catch basin cleaning to detect possible illicit discharges by visually assessing the contents for the following: unusual color or odor, excessive oil, foam or scum, viscosity, or other suspicious characteristics."

_

NOTE: This form is to be completed in its entirety each permit year per Maine Department of Environmental Protection.

IF "YES"		nformation collected. lescribe your observations as CH CATEGORY	follows:	
ODOR	COLOR	FLOATABLES	VISCOSITY	DEPOSITS
Petroleum	Grey	Algae/scum	Low, if like water	Sediments (i
Rancid/Sour	Black	Foam/suds	High, if like oil or molasses	Petroleum
Sewage/Septic	Brown	Oil/sheen		Leaves
Organic	Green	Garbage/debris	ABNORMAL VEGETATION	Iron staining
Other	Other	Sewage	Excessive growth	Other
None	Clear	Other	Stressed/dry/discolored	None

DATA COLLECTED FOR PERMIT YEAR #_____

									COLLECT DATA AS PART OF CATCH BASIN CLEANOUT				Т		DEPOSITS OR		ANN	CT DAT UAL IN	SPECT	TIONS						Indicate amoun
DATE OF	CB IDENTIFIER				TOWN	ASSOCIATED OUTFALL		DOR describe)						describe)		SITS OR INING		ORMAL TATION		IAGE describe)		PE OF LOW	SUSPECTED ILLICIT	CLEANED OUT	NEEDS CLEANING	INITIALS OF IN include other su
CLEANOUT			41.77 NB/Med				CB		СВ	OF	СВ		СВ	OF	CB			OF	СВ		СВ		DISCHARGE	Yes/No	Yes/No	any damage ob
	CB0280	Median	Median	45.3	South Portland**	OF0192																				
	CB0281	Median	Median	45.3	South Portland**	OF0193																				
	CB0282	Median	Median	45.4	South Portland**	OF0194																				
	CB0283	Median	Median	45.6	South Portland**	OF0195																				
	CB0284	Median	Median	45.8	South Portland**	OF0196																				
	CB0296	Crosby Ma	int	45.8	South Portland**	OF0203																				
	CB0297	Crosby Ma	int	45.8	South Portland**	OF0203		\succ		\succ		\succ		\succ		$>\!$		\succ		\succ		\succ				
	CB0298	Crosby Ma	int	45.8	South Portland**	OF0203		\succ		imes		\times		\succ		\times		\succ		\succ		imes				
	CB0299	Crosby Ma	int	45.8	South Portland**	OF0203		\succ		\times	[\times	[\succ		\times		\succ		\succ	1	\times				
	CB0270	SB	Shoulder	45.9	South Portland**	OF0188																				
	CB0271	SB	Median	45.9	South Portland**	OF0188		\times		\succ		\times		\times		\times		\succ		\succ		\times				
	CB0272	Median	Median	45.9	South Portland**	OF0188		\bowtie		\bigtriangleup		\triangleleft	*	\triangleleft		\triangleleft		\triangleleft		>		\bigtriangleup				
	CB0272	NB	Median	45.9	South Portland**	OF0188	1	>	`	>	>	>	*	>	1	>		>		>		>	1			+
																< >										-
	CB0285	NB	Shoulder	45.9	South Portland**	OF0197																				
	CB0286	Median	Median	45.95	South Portland**	OF0198																				
	CB0287	Exit 46 nb		46.1	South Portland**	OF0199		\sim		\sim				\sim		\sim		\sim		\sim		\sim				
	CB0288	Exit 46 nb	Median	46.1	South Portland**	OF0199		\Leftrightarrow		\diamond		\bigcirc		\Leftrightarrow		\diamond		\Leftrightarrow		\diamondsuit		\Leftrightarrow	×			
	CB0289	NB	Shoulder	46.1	South Portland**	OF0199		$\mathrel{>}$		\bigtriangleup		\bigtriangleup		\bigtriangleup		\overleftrightarrow		$\mathrel{>}$		\bigtriangleup	-	\bigtriangleup	•			
	CB0290	NB	Median	46.1	South Portland**	OF0199		\sim		$\left \right>$		$\left \right>$		\sim		\sim		\triangleleft		$\left \right>$	-	$\left \right>$				
	CB0291	Median	Median	46.1	South Portland**	OF0199		\geq		\geq	>	\geq	>	\geq		>		\geq		\geq	.	\geq				
	CB0292	SB	Median	46.1	South Portland**	OF0199		$>\!\!\!\!>$		$>\!$		\times		$>\!\!\!\!>$		$>\!$		$>\!$		\times		$>\!\!\!\!>$				
	CB0293	Median	Median	46.4	South Portland**	OF0200																				
	CB0317	Exit 56 nb	Median	46.4	South Portland**	OF0215																				
	CB0318	Exit 46 sb	Median	46.4	South Portland**	OF0216																				
	CB0319	Exit 46 sb	Median	46.4	South Portland**	OF0217																				
	CB0294	Median	Median	46.5	South Portland**	OF0201																				
	CB0295	Median	Median	46.55	South Portland**	OF0202																				
																										1
	CB0195	Median	Median	46.77	Portland	OF0130									l — —								1			+
	CB0196	Median	Median	46.79	Portland	OF0131																	<u> </u>			+
	CB0136	NB	Shoulder	46.81	Portland	OF0091		\searrow		\sim	1	\sim		\searrow		\searrow		\searrow		\sim		\sim	1		+	+
	CB0137	NB	Median	46.81	Portland	OF0091		\Leftrightarrow		\bigcirc		\bigcirc		\bigcirc		\bigcirc		\Leftrightarrow		\bigcirc	-	\bigcirc	•			+
	CB0138	Median	Median	46.81	Portland	OF0091		\diamondsuit		\bigcirc	>	\bigcirc	>	\diamondsuit		\diamondsuit		\Leftrightarrow		\diamondsuit	>	\bigcirc				+
	CB0139	SB	Median	46.81	Portland	OF0091	<u> </u>	\nearrow		\sim		\nearrow		\sim		\sim		\nearrow		\nearrow		\sim				+
	CB0194	SB	Shoulder	46.81	Portland	OF0129	 				-															+
	CB0140	Median	Median	46.92	Portland	OF0092	 			 	1		 									 	ļ			
	CB0197	NB	Exit Ramp	47	Portland	OF0132																				
	CB0198	SB	Exit Ramp	47	Portland	OF0133																				
	CB0199	SB	Exit Ramp	47	Portland	OF0134																				
	CB0200	NB	Exit Ramp		Portland	OF0135																				
	CB0201	NB	Exit Ramp		Portland	OF0135		\succ		\succ		\succ	[\succ		\times		\times		\succ	[\succ				
	CB0141	Median	Median	47.03	Portland	OF0093	Ī																l			1
	CB0141	Median	Median	47.13	Portland	OF0094	1																1			1
		Median	Median	47.35	Portland	OF8841	t	1		1	1		1									1	1			1
	CB8833						<u> </u>																1			+
L	CB0143	NB	Shoulder	47.51	Portland	OF0095	I	<u> </u>	L	<u> </u>	<u> </u>	<u> </u>	<u> </u>	I	I		I	L	L	I	1	1	1	1	1	1

Sediments (if more than half full, must be cleaned out)

ron staining (which is red-orange-brown discoloration of soils)

INSPECT	or and a	NY COM	MENTS		
suspicious	characteris	stics and	/or	F NECESSAF	יער
observeu (USEINEL		PAGE	- NECESSAI	(1

DIRECTIONS:

MPDES Permit Part IV(D) 3. Illicit Discharge and Elimination (IDDE). Each permittee must develop, implement and enforce a program to detect and eliminate illicit discharges and non-stormwater discharges, as definied in 06-096CMR521(9)(b)(2), except as provided in Part IV(D)3(c) of this permit into any small MS4.

MTA's SWMP states that MTA shall... "Utilize regularly scheduled catch basin cleaning to detect possible illicit discharges by visually assessing the contents for the following: unusual color or odor, excessive oil, foam or scum, viscosity, or other suspicious characteristics."

Г

NOTE: This form is to be completed in its entirety each permit year per Maine Department of Environmental Protection.

Indicate "YES" or "NO" for any of the information collected.													
IF "YES	" is correct, please of	lescribe your observations as	follows:										
POSSIBLE DESCRIPTIONS FOR EACH CATEGORY													
ODOR	COLOR	FLOATABLES	VISCOSITY	DEPOSITS									
Petroleum	Grey	Algae/scum	Low, if like water	Sediments (i									
Rancid/Sour	Black	Foam/suds	High, if like oil or molasses	Petroleum									
Sewage/Septic	Brown	Oil/sheen	-	Leaves									
Organic	Green	Garbage/debris	ABNORMAL VEGETATION	Iron staining									
Other	Other	Sewage	Excessive growth	Other									
None	Clear	Other	Stressed/dry/discolored	None									

DATA COLLECTED FOR PERMIT YEAR #_____

	JULY							CATC	H BASI	TA AS P IN CLEA	NOUT	Г				ANNU	JAL IN	SPECT							Indicate amoun
DATE OF	CB IDENTIFIER		CB LOCATIO		TOWN	ASSOCIATED OUTFALL	ODOR (If yes, describe)		DLOR describe)	FLOAT (If Yes, d		VISCO (If Yes, c		DEPOS STAI		ABNOI VEGIT/		DAM (If Yes, o		TYPE FLC		SUSPECTED ILLICIT	CLEANED OUT	NEEDS CLEANING	INITIALS OF IN include other su
CLEANOUT		(Example	: 41.77 NB/Mee	d. Shoulder)			CB OF	СВ	OF	СВ	OF	СВ	OF	СВ	OF	СВ	OF	CB	OF	СВ	OF	DISCHARGE	Yes/No	Yes/No	any damage ob
	CB0144	NB	Median	47.51	Portland	OF0095		>	\diamondsuit		\Leftrightarrow		\bigcirc		\Leftrightarrow		\Leftrightarrow		\Leftrightarrow		\Leftrightarrow				
	CB0145	Median	Median	47.51	Portland	OF0095		>	\Leftrightarrow		\Leftrightarrow		\Leftrightarrow		\Leftrightarrow		\Leftrightarrow		\bigcirc		\Leftrightarrow				
	CB0146	SB	Median	47.51	Portland	OF0095			\wedge		\wedge		\wedge				\wedge								
	CB0192	SB	Shoulder	47.58	Portland	OF0128			\sim		\searrow		\checkmark		\checkmark		\checkmark		\searrow		\checkmark				
	CB0193	SB	Shoulder	47.58	Portland	OF0128			\frown		\frown		\frown		\frown		\frown		\frown		\frown				
	CB0147	Median	Median	47.63	Portland	OF0096																			
	CB8838	Median	Median	47.75	Portland	OF8846																			
	CB0191	Median	Median	47.96	Portland	OF0191																			
	CB0202	NB	Shoulder	48	Portland	OF0136																			
	CB0203	SB	Shoulder	48	Portland	OF0137																			
	CB0148	Median	Median	48.1	Portland	OF0097																			
	CB8839	Median	Median	48.3	Portland	OF8847																			
	CB0149	Median	Median	48.39	Portland	OF0098																			
	CB0150	Median	Median	48.52	Portland	OF0099																			
	CB0151	NB	Shoulder	48.6	Portland	OF0100			\sim		\checkmark		\checkmark		\searrow		\checkmark		\searrow		\checkmark				
	CB0152	NB	Median	48.6	Portland	OF0100		>	\Leftrightarrow		\Leftrightarrow		\bigcirc		\bigcirc		\Leftrightarrow		\Leftrightarrow		\Leftrightarrow				
	CB0153	NB	Median	48.6	Portland	OF0100		>	\Leftrightarrow		\Leftrightarrow	-	\bigcirc		\bigcirc		\Leftrightarrow		\bigcirc		\Leftrightarrow				
	CB0154	Median	Median	48.6	Portland	OF0100		>	\Leftrightarrow		\Leftrightarrow		\bigcirc		\bigcirc		\Leftrightarrow		\bigcirc		\Leftrightarrow				
	CB0155	SB	Median	48.6	Portland	OF0100			\frown		\sim		\frown		\sim		\sim		\frown		\frown				
	CB0190	SB	Shoulder	48.66	Portland	OF0126																			
	CB0156	Median	Median	48.73	Portland	OF0101																			
	CB9988	Median	Median	49	Portland	OF8843																			
	CB8832	Median	Median	49.05	Portland	OF8839																			
	CB0189	Median	Median	49.21	Portland	OF0125																			
	CB0157	Median	Median	49.35	Portland	OF0102																			
	CB0158	Median	Median	49.45	Portland	OF0103																			
	CB0188	Median	Median	49.58	Portland	OF0124																			
	CB0187	Median	Median	49.67	Portland	OF0123																			
	CB0159	NB	Shoulder	49.71	Portland	OF0104																			
	CB0183	NB	Median	49.75	Portland	OF0122			\sim		\checkmark		\checkmark		\checkmark		\checkmark		\searrow		\checkmark				
	CB0184	SB	Median	49.75	Portland	OF0122		>	\Leftrightarrow		\Leftrightarrow		\Leftrightarrow		\Leftrightarrow		\Leftrightarrow		\Leftrightarrow		\Leftrightarrow				
	CB0185	Median	Median	49.75	Portland	OF0122		>	\Leftrightarrow		\Leftrightarrow		\bigcirc		\Leftrightarrow		\Leftrightarrow		\Leftrightarrow		\Leftrightarrow				
	CB0186	SB	Shoulder	49.75	Portland	OF0122					\sim		\sim		\sim		\sim		\sim		\sim				
	CB0182	Median	Median	49.88	Portland	OF0121																			
	CB0181	Median	Median	50.32	Portland	OF0120																			
	CB0180	Median	Median	50.43	Portland	OF0119																			
	CB0160	Median	Median	50.5	Portland	OF0105			+	$\left \right $															
	CB0179	Median	Median	50.66	Portland	OF0118																			
	CB0178	Median	Median	50.77	Portland	OF0117																			
	CB0161	NB	Shoulder	50.83	Portland	OF0106			\searrow		\searrow		\searrow		\checkmark		\searrow		\searrow		\checkmark				
	CB0162	NB	Median	50.83	Portland	OF0106	\vdash	>	\Leftrightarrow		\Leftrightarrow		\Leftrightarrow		\Leftrightarrow		\Leftrightarrow		\Leftrightarrow		\Leftrightarrow				
	CB0163	Median	Median	50.83	Portland	OF0106	\vdash	>	\Leftrightarrow		\Leftrightarrow		\Leftrightarrow		\Leftrightarrow		\Leftrightarrow		\Leftrightarrow		\Leftrightarrow				
	CB0164	SB	Median	50.83	Portland	OF0106			\frown		\sim		\sim		\sim		\sim		\sim		\sim				
L	CB0177	SB	Shoulder	50.87	Portland	OF0116			1									I							

Sediments (if more than half full, must be cleaned out)

Iron staining (which is red-orange-brown discoloration of soils)

nount of sediments observed, if >50% of catchment, must be cleaned out
F INSPECTOR AND ANY COMMENTS er suspicious characteristics and/or
e observed (USE THE BACK OF PAGE IF NECESSARY)

MPDES Permit Part IV(D) 3. Illicit Discharge and Elimination (IDDE). Each permittee must develop, implement and enforce a program to detect and eliminate illicit discharges and non-stormwater discharges, as definied in 06-096CMR521(9)(b)(2), except as provided in Part IV(D)3(c) of this permit into any small MS4.

MTA's SWMP states that MTA shall... "Utilize regularly scheduled catch basin cleaning to detect possible illicit discharges by visually assessing the contents for the following: unusual color or odor, excessive oil, foam or scum, viscosity, or other suspicious characteristics."

Г

NOTE: This form is to be completed in its entirety each permit year per Maine Department of Environmental Protection.

IF "YES	S" is correct, plea	the information collected. Ise describe your observation R EACH CATEGORY	ns as follows:	
ODOR	COLOR	FLOATABLES	VISCOSITY	DEPOSITS
Petroleum	Grey	Algae/scum	Low, if like water	Sediments (i
Rancid/Sour	Black	Foam/suds	High, if like oil or molasses	Petroleum
Sewage/Septic	Brown	Oil/sheen	•	Leaves
Organic	Green	Garbage/debris	ABNORMAL VEGETATION	Iron staining
Other	Other	Sewage	Excessive growth	Other
None	Clear	Other	Stressed/dry/discolored	None

DATA COLLECTED FOR PERMIT YEAR #_____

														COLLECT DATA AS PART OF ANNUAL INSPECTIONS DEPOSITS OR ABNORMAL DAMAGE TYPE OF												
OF	CB IDENTIFIER	with r	earest Mile	Marker	TOWN	ASSOCIATED OUTFALL	(If yes,	describe)	(If Yes,	describe)	(If Yes,	describe)	(If Yes,	describe)	STA	INING	VEGI	TATION	(If Yes,	describe)	FL	.ow	SUSPECTED ILLICIT	CLEANED OUT	NEEDS CLEANING	INITIALS OF IN include other su
CLEANOUT		(Example	: 41.77 NB/Med	d. Shoulder)			СВ	OF	CB	OF	CB	OF	CB	OF	CB	OF	CB	OF	CB	OF	CB	OF	DISCHARGE	Yes/No	Yes/No	any damage ob
	CB0165	Median	Median	50.94	Portland	OF0107																				
	CB0166	Median	Median	51.04	Portland	OF0108																				
	CB0167	Median	Median	51.19	Portland	OF0109																			+	
	CB9989	Median	Median	51.3	Portland																					
	CB9990	Median	Median	51.38	Portland																				+	
	CB0176	Median	Median	51.5	Portland	OF0115																			+	
	CB0168	Median	Median	51.59	Portland	OF0110																			+	
	CB0175	Median	Median	51.7	Portland	OF0114																			+	
	CB0169	Median	Median	51.74	Portland	OF0111																				
	CB0170	NB	Shoulder	51.85	Falmouth	OF0112		\searrow		\searrow		\searrow		\searrow		\searrow		\searrow		\searrow		\searrow			+	
	CB0171	NB	Median	51.85	Falmouth	OF0112		\Leftrightarrow	>	\Leftrightarrow	>	\Leftrightarrow	-	\Leftrightarrow		\Leftrightarrow	-	\Leftrightarrow		\Leftrightarrow		\Leftrightarrow			+	
	CB0172	Median	Median	51.85	Falmouth	OF0112		\Leftrightarrow		\Leftrightarrow		\Leftrightarrow		\Leftrightarrow		\Leftrightarrow		\Leftrightarrow		\bigcirc		\Leftrightarrow				
	CB0173	SB	Median	51.85	Falmouth	OF0112		\sim	-	$ \ \ \ \ \ \ \ \ \ \ \ \ \ \ \ \ \ \ \$		\sim		\sim		\sim		\sim		\sim		\sim			+	
	CB0174	SB	Shoulder	51.9	Falmouth	OF0113																			-	
	CB8845	Median	Median	52	Falmouth	OF8861																			+	
	CB9991	Median	Median	52.1	Falmouth	OF8860																				
	CB8842	SB	Shoulder	52.15	Falmouth	OF8849																			+	
	CB8843	Median	Median	52.3	Falmouth	OF8850																			+	
	CB8840	SB	Shoulder	52.35	Falmouth	OF8837																			+	
	CB8844	SB	Shoulder	52.4	Falmouth	OF8851																			+	
	CB9999	Median	Median	52.4	Falmouth	OF8852																			+	
	CB9993	Median	Median	52.4	Falmouth	OF8854								-							-					
	CB8841	NB	Shoulder	52.5	Falmouth	OF8848								-							-					
	CB9992	Median	Median	52.5	Falmouth	OF8853								-							-					
	CB9998	Median	Median	52.6	Falmouth	OF8859																			+	
	CB9997	Median	Median	52.7	Falmouth	OF8858								-							-					
	CB9996	Median	Median	52.8	Falmouth	OF8857																				
	CB9995	Median	Median	53	Falmouth	OF8856																				
	CB9994	Median	Median	53.2	Falmouth	OF8855																				
	CB0218	SB	Exit Ramp	F0	Falmouth Spur	OF0148																				
	CB0219	SB	Exit Ramp		Falmouth Spur	OF0149																				
	CB0220	SB	Exit Ramp		Falmouth Spur	OF0150																				
	CB0204	Median	Median	F0.55	Falmouth Spur	OF0139																				
	CB0205	Median	Median	F0.563	Falmouth Spur	OF0141																				
	CB0217	Median	Median	F0.73	Falmouth Spur	OF0143 OF0147																				
	CB0213	EB	Median	F0.76	Falmouth Spur	OF0146						\sim		\sim												
	CB0214	Median	Median	F0.76	Falmouth Spur	OF0146		\diamondsuit		\diamond		\diamondsuit	-	\diamondsuit		\diamond		\diamondsuit		\bigcirc		\diamondsuit				
	CB0215	WB	Shoulder	F0.76	Falmouth Spur	OF0146		\diamondsuit	>	\diamondsuit	>	\bigcirc	`	\diamondsuit		\diamondsuit	`	\diamondsuit		\bigcirc	>	\diamondsuit				
	CB0216	WB	Median	F0.76	Falmouth Spur	OF0146		\nearrow		\nearrow		\nearrow		\nearrow		\nearrow		\nearrow		\nearrow		\nearrow				
	CB0212	Median	Median	F0.81	Falmouth Spur	OF0145	 			+	+					+							<u> </u>		<u> </u>	
	CB0211	Median	Median	F1.06	Falmouth Spur	OF0144	 			+	+					+							<u> </u>		<u> </u>	
	CB0206	EB	Shoulder	F1.17	Falmouth Spur	OF0140	 			+	+					+							<u> </u>		<u> </u>	
	CB0207	EB	Median	F1.18	Falmouth Spur	OF0142	 	\succ														\succ			<u> </u>	
	CB0208	Median	Median	F1.18	Falmouth Spur	OF0142		\nearrow		\nearrow		\nearrow		\nearrow		\nearrow		\searrow		\nearrow		\nearrow			<u> </u>	

Sediments (if more than half full, must be cleaned out)

ron staining (which is red-orange-brown discoloration of soils)

nount of sediments observed, if >50% of catchment, must be cleaned out
F INSPECTOR AND ANY COMMENTS er suspicious characteristics and/or
e observed (USE THE BACK OF PAGE IF NECESSARY)

DIRECTIONS:

MPDES Permit Part IV(D) 3. Illicit Discharge and Elimination (IDDE). Each permittee must develop, implement and enforce a program to detect and eliminate illicit discharges and non-stormwater discharges, as definied in 06-096CMR521(9)(b)(2), except as provided in Part IV(D)3(c) of this permit into any small MS4.

MTA's SWMP states that MTA shall... "Utilize regularly scheduled catch basin cleaning to detect possible illicit discharges by visually assessing the contents for the following: unusual color or odor, excessive oil, foam or scum, viscosity, or other suspicious characteristics."

_

NOTE: This form is to be completed in its entirety each permit year per Maine Department of Environmental Protection.

Indicate "YES" or "	NO" for any of the in	formation collected.		
IF "YES"	is correct, please de	escribe your observations as t	follows:	
POSSIBLE DESCI	RIPTIONS FOR EAC	CH CATEGORY		
ODOR	COLOR	FLOATABLES	VISCOSITY	DEPOSITS
Petroleum	Grey	Algae/scum	Low, if like water	Sediments (i
Rancid/Sour	Black	Foam/suds	High, if like oil or molasses	Petroleum
Sewage/Septic	Brown	Oil/sheen		Leaves
Organic	Green	Garbage/debris	ABNORMAL VEGETATION	Iron staining
Other	Other	Sewage	Excessive growth	Other
None	Clear	Other	Stressed/dry/discolored	None

DATA COLLECTED FOR PERMIT YEAR #_____

	JUL	r	' т		I	-	COLLECT DATA AS PART OF CATCH BASIN CLEANOUT					F		COLLECT DATA AS PART OF ANNUAL INSPECTIONS									Indicate amount			
DATE OF	CB IDENTIFIER		CB LOCATIO nearest Mile		TOWN	ASSOCIATED OUTFALL		DOR describe)	COLC (If Yes, de		FLOATABI (If Yes, desc		VISCO (If Yes, d			SITS OR INING		ORMAL TATION		IAGE describe)		E OF .OW	SUSPECTED ILLICIT	CLEANED OUT	NEEDS	INITIALS OF INS include other sus
CLEANOUT	IDENTITIEN		e: 41.77 NB/Med			COTTALE	CB	OF	CB	OF		OF	CB	OF	CB	OF	CB	OF	CB	OF	СВ	OF	DISCHARGE	Yes/No		any damage obs
	CB0209	WB	Median	F1.18	Falmouth Spur	OF0142		\ge		\ge	\downarrow	\leq		\times		\ge		\ge		\ge		\ge				
	CB0210	WB	Shoulder	F1.18	Falmouth Spur	OF0142		\succ		\succ		<		\succ		\succ		\succ		\succ		$>\!$				
	CB0221	Median	Median	F3.7	Falmouth Spur	OF0151																				
	CB0117	NB	Shoulder	41.03	Scarborough	OF0074 OF0079																				
	CB0121	Median	Median	41.21	Scarborough	OF0075&80																				
	CB0122	Median	Median	41.3	Scarborough	OF0076&81																				
	CB0123	Median	Median	41.38	Scarborough	OF0077&82																				
	CB0124	NB	Shoulder	41.38	Scarborough	OF0077&82		\succ		\succ		<		\times		\succ		\succ		\succ		\succ				
	CB0125	NB	Shoulder	41.47	Scarborough	OF0078&83																				
	CB0126	NB	Median	41.47	Scarborough	OF0078&83		\geq		\ge		\leq		\ge		\geq		\ge		\ge		\ge				
	CB0127	Median	Median	41.47	Scarborough	OF0078&83		\geq		\ge		\leq		\ge		\geq		\geq		\ge		\ge				
	CB0128	SB	Median	41.47	Scarborough	OF0078&83		\succ		\times		<		\times		\succ		\succ		\succ		$>\!\!\!\!>$				
	CB0129	Median	Median	41.51	Scarborough	OF0079&84																				
	CB0130	Median	Median	41.6	Scarborough	OF0085																				
	CB0116	Median	Median	41.79	Scarborough	OF0086																				
	CB0132	Median	Median	41.77	Scarborough	OF0086		\succ		\times		<		\times		\succ		\succ		\succ		\times				
	CB0115	Median	Median	41.89	Scarborough	OF0087																				
	CB0133	Median	Median	41.87	Scarborough	OF0087		\times		\succ		<		\times		\times		\times		\times		\times				
	CB0131	Median	Median	41.68	Scarborough	OF0088																				
	CB0134	SB	Shoulder	41.47	Scarborough	OF0089																				
	CB0118	NB	Median	41.03	Scarborough	OF0090																				
	CB0119	Median	Median	41.03	Scarborough	OF0090		\geq		\ge		\leq		\ge		\geq		\geq		\geq		\ge			<u> </u>	
	CB0120	SB	Median	41.03	Scarborough	OF0090		\succ		\times		<		imes		\succ		\times		\succ		\times			<u> </u>	
	CB0135	SB	Shoulder	41.03	Scarborough	OF0135																			<u> </u>	

** Long Creek Watershed

Sediments (if more than half full, must be cleaned out)

Iron staining (which is red-orange-brown discoloration of soils)

mount of sediments observed, if	>50% of catchment, must
be cleaned out	

DF INSPECTOR AND ANY COMMENTS eer suspicious characteristics and/or ge observed (USE THE BACK OF PAGE IF NECESSARY)

MPDES Permit Part IV(D) 3. Illicit Discharge and Elimination (IDDE).

DATA COLLECTED FOR PERMIT YEAR #

Each permittee must develop, implement and enforce a program to detect and eliminate illicit discharges and non-stormwater discharges, as defined in 06-096CMR521(9)(b)(2),

except as provided in Part IV(D)3(c) of this permit into any small MS4. MTA's SWMP states that MTA shall...

CB0074

CB0075

CB0076

Median

Median

Median

Median

Median

Median

33.87 Saco

33.97 Saco

34.04 Saco

OF0047

OF0048

OF0049

"Utilize regularly scheduled catch basin cleaning to detect possible illicit discharges by visually assessing the contents for the following: unusual color or odor, excessive oil, foam or scum, viscosity, or other suspicious characteristics."

Note: This form is to be completed in its entirety each permit year per Maine Department of Environmental Services.

COLLECT DATA AS PART OF COLLECT D JULY TO JUNE CATCH BASIN (CB) CLEANOUT ANNUAL CB LOCATION TOWN ASSOCIATED ODOR FLOATABLES VISCOSITY DEPOSITS OR ABNORMA DATE СВ COLOR OF **IDENTIFIER** with nearest Mile Marker OUTFALL (Yes or No) (Yes or No) STAINING VEGETATIO ACTIVITY CB OF CB OF CB OF CB OF CB OF CB O (Example: 41 77 NB/Med, Shoulder) CB0047 NB Shoulder 32 Biddeford OF0029 OF0030 CB0048 SB Shoulder 32 Biddeford CB0049 SB Median 32 Biddeford OF0030 Median 32 Biddeford OF0030 CB0050 Median CB0051 NB Median 32 Biddeford OF0030 OF0031 CB0052 Median 32.05 Biddeford Median CB0053 Median Median 32.23 Biddeford OF0032 CB0054 Median Median 32.33 Biddeford OF0033 CB0055 Median 32.43 Biddeford OF0034 SB CB0056 Median Median 32.43 Biddeford OF0034 CB0057 NB Median 32.43 Biddeford OF0034 32.6 Biddeford OF0035 CB0058 Median Mediar OF0036 CB0059 Median Median 32.7 Biddeford OF0036 CB0060 SB Median 32.7 Biddeford OF0036 CB8847 NB Median 32.7 Biddeford CB0061 SB Median 32.89 Biddeford OF0037 CB0062 32.89 Biddeford OF0037 Median Median CB0063 NB Median 32.89 Biddeford OF0037 Median OF8845 CB8835 32.95 Biddeford Median CB0064 Median Median 33.21 Saco OF0038 CB0065 Median 33.3 Saco OF0039 Median 33.4 Saco OF0040 CB0066 SB Shoulder 33.4 Saco OF0041 CB0067 Median Shoulder CB0068 NB Shoulder 33.4 Saco OF0041 CB8834 SB Median 33.4 Saco OF0042 33.4 Saco OF0042 CB8831 Median SB CB8830 Median Median 33.4 Saco OF0042 CB8829 NB 33.4 Saco OF0042 Median CB8828 NB Median 33.4 Saco OF0042 OF0042 CB0069 Median Median 33.43 Saco 33.49 Saco CB0070 Median OF0043 Median CB0071 Median Median 33.59 Saco OF0044 CB0072 Median Median 33.68 Saco OF0045 33.78 Saco CB0073 Median OF0046 Median

DIRECTIONS:

Indicate "YES" or "NO" for any of the information collected.

IF "YES" is correct, please describe your observations as follows:

POSSIB	LE DESCH	RIPTIONS	FOR EAC	HCATE	GORY							
Petroleum Grey Algae/scu			ım	Low, if like wa	ater	Sediments (if more than half full, must be cleaned out)						
Rancid/S	Sour	Black		Foam/suc	ds	High, if like of	l or molasses	s Petroleum				
Sewage/	Septic	Brown		Oil/sheen	1	-		Leaves				
Organic	-	Green		Garbage/	debris	ABNORMAL	VEGETATIC	D Iron staining (which is red-orange-brown discoloration of soils)				
Other		Other		Sewage		Excessive gro	owth	Other				
None		Clear		Other		Stressed/dry/	discolored	None				
UAL IN	TA AS F					4 ~		Indicate amount of sediments observed, if >50% of catchment, must be cleaned out				
ORMAL	DAN	IAGE	TYPE	EOF	SUSPECTED	CLEANED	NEEDS	INITIALS OF INSPECTOR AND ANY COMMENTS				
TATION			FLO	W	ILLICIT	OUT	CLEANING	include other suspicious characteristics and/or				
OF	CB	OF	CB	OF	DISCHARGE	Yes/No	Yes/No	any damage observed				

MPDES Permit Part IV(D) 3. Illicit Discharge and Elimination (IDDE).

Each permittee must develop, implement and enforce a program to detect and eliminate illicit discharges and non-stormwater discharges, as defined in 06-096CMR521(9)(b)(2), except as provided in Part IV(D)3(c) of this permit into any small MS4.

MTA's SWMP states that MTA shall...

CB0104

CB0105

NB

NB

Shoulder

Median

35.75 Saco**

35.75 Saco**

OF0066

OF0066

"Utilize regularly scheduled catch basin cleaning to detect possible illicit discharges by visually assessing the contents for the following: unusual color or odor, excessive oil, foam or scum, viscosity, or other suspicious characteristics."

Note: This form is to be completed in its entirety each permit year per Maine Department of Environmental Services.

DATA COLLECTED FOR PERMIT YEAR # COLLECT DATA AS PART OF COLLECT DATA AS PART OF JULY TO JUNE CATCH BASIN (CB) CLEANOUT ANNUAL INSPECTIONS SUSPECTED CL CB LOCATION TOWN ASSOCIATED ODOR COLOR FLOATABLES VISCOSITY DEPOSITS OR ABNORMAL TYPE OF DATE СВ DAMAGE OF **IDENTIFIER** with nearest Mile Marker OUTFALL (Yes or No) (Yes or No) STAINING VEGETATION FLOW ILLICIT ACTIVITY CB OF DISCHARGE (Example: 41.77 NB/Med, Shoulder) CB0077 Median Median 34.13 Saco OF0050 Median 34.23 Saco OF0051 CB0078 Median CB0080 SB Shoulder 34.39 Saco OF0053 CB0079 Median Median 34.4 Saco OF0052 OF0053 CB0081 SB Shoulder 34.4 Saco 34.53 Saco OF0054 CB0082 NB Median Median OF0054 CB0083 Median 34.53 Saco 34.53 Saco OF0054 CB0084 Median SB OF0055 CB0085 SB Shoulder 34.53 Saco OF0056 CB0086 Median 34.71 Saco Median CB0087 Median Median 34.79 Saco OF0057 34.85 Saco OF0058 CB0088 SB Shoulder 34.85 Saco OF0058 CB0091 Median Median CB0089 NB 34.85 Saco OF0059 Shoulder OF0059 34.85 Saco CB0090 NB Shoulder OF8844 CB8837 Median Median 34.9 Saco OF0060 CB0092 Median Median 34.99 Saco 35.07 Saco OF0061 CB0093 Median Median 35.3 Saco OF0062 CB8851 Median Median 35.35 Saco OF0062 CB0094 NB Shoulder CB0095 NB Median 35.35 Saco OF0062 CB0097 Median 35.35 Saco OF0062 Median 35.35 Saco OF0062 CB0098 SB Median CB0096 SB Shoulder 35.35 Saco OF0063 CB0099 NB Shoulder 35.55 Saco** OF0064 CB0100 35.55 Saco** OF0064 NB Median OF0064 CB0101 Median Median 35.55 Saco** CB0102 SB Median 35.55 Saco** OF0064 OF0065 CB0103 SB Shoulder 35.64 Saco** 35.7 Saco** OF0069 CB0110 SB Exit Ramp 35.7 Saco** OF0070 CB0111 SB Exit Ramp Exit Ramp CB0112 35.7 Saco** OF0071 SB OF0072 CB0113 Exit Ramp 35.7 Saco** OF0073 CB0114 Exit Ramp 35.7 Saco** SB

DIRECTIONS:

Petroleum

Organic

Other

None

Rancid/Sour

Sewage/Septic

Indica

Grey

Black

Brown

Green

Other

Clear

Indicate "YES" or "NO" for any of the information collected.
IF "YES" is correct, please describe your observations as follow
POSSIBLE DESCRIPTIONS FOR EACH CATEGORY

Algae/scum

Garbage/debris

Foam/suds

Oil/sheen

Sewage

Other

ws:

Low, if like water	Sediments (if more than half full, must be cleaned out)
High, if like oil or molasses	s Petroleum
	Leaves
ABNORMAL VEGETATIO	Iron staining (which is red-orange-brown discoloration of soils)
Excessive growth	Other
Stressed/dry/discolored	None
	(Indicate amount of sediments observed, if >50% of catchment,

4		Indicate amount of sediments observed, it >50% of catchment, must be cleaned out
EANED	NEEDS	INITIALS OF INSPECTOR AND ANY COMMENTS
OUT	CLEANING	include other suspicious characteristics and/or
Yes/No	Yes/No	any damage observed

DIRECTIONS:

MPDES Permit Part IV(D) 3. Illicit Discharge and Elimination (IDDE). Each permittee must develop, implement and enforce a program to detect and eliminate illicit discharges and non-stormwater discharges, as defined in 06-096CMR521(9)(b)(2), except as provided in Part IV(D)3(c) of this permit into any small MS4.

MTA's SWMP states that MTA shall...

"Utilize regularly scheduled catch basin cleaning to detect possible illicit discharges by visually assessing the contents for the following: unusual color or odor, excessive oil, foam or scum, viscosity, or other suspicious characteristics."

Note: This form is to be completed in its entirety each permit year per Maine Department of Environmental Services.

DATA COLLECTED FOR PERMIT YEAR # COLLECT DATA AS PART OF COLLECT DATA AS PART OF JULY TO JUNE CATCH BASIN (CB) CLEANOUT ANNUAL INSPECTIONS SUSPECTED CL ABNORMAL CB LOCATION TOWN ASSOCIATED ODOR FLOATABLES VISCOSITY DEPOSITS OR TYPE OF DATE СВ COLOR DAMAGE OF **IDENTIFIER** with nearest Mile Marker OUTFALL (Yes or No) (Yes or No) STAINING VEGETATION FLOW ILLICIT ACTIVITY CB OF DISCHARGE (Example: 41.77 NB/Med. Shoulder) 35.75 Saco** OF0066 CB0106 Median Median OF0066 CB0107 SB Median 35.75 Saco** 35.79 Saco** OF0067 CB0108 Median Median 35.87 Saco** OF0068 CB0109 SB Shoulder CB8852 Median 35.9 Saco** OF8863 Median OF8833 CB8827 Median Median Exit 36 Saco** CB8826 Median Exit 36 Saco** OF8834 Median OF8835 CB8825 Median Median Exit 36 Saco** CB8824 Exit 36 OF8836 Median Median Saco**

** Goosefare Brook Watershed

Indicate "YES" or	"NO" for any o	of the information collected.	
IF "YES	S" is correct, pl	ease describe your observatio	ons as fo
POSSIBLE DES	CRIPTIONS F	OR EACH CATEGORY	
Petroleum	Grey	Algae/scum	Le
Rancid/Sour	Black	Foam/suds	Н
Sewage/Septic	Brown	Oil/sheen	
Organic	Green	Garbage/debris	Α
Other	Other	Sewage	E
None	Clear	Other	S

ollows:

ow, if like water Sediments (if more than half full, must be cleaned out) ligh, if like oil or molasses Petroleum Leaves ABNORMAL VEGETATIO Iron staining (which is red-orange-brown discoloration of soils) Excessive growth Other Stressed/dry/discolored None

		Indicate amount of sediments observed, if >50% of catchment, must be cleaned out
	NEEDS	INITIALS OF INSPECTOR AND ANY COMMENTS
OUT	-	include other suspicious characteristics and/or
Yes/No	Yes/No	any damage observed



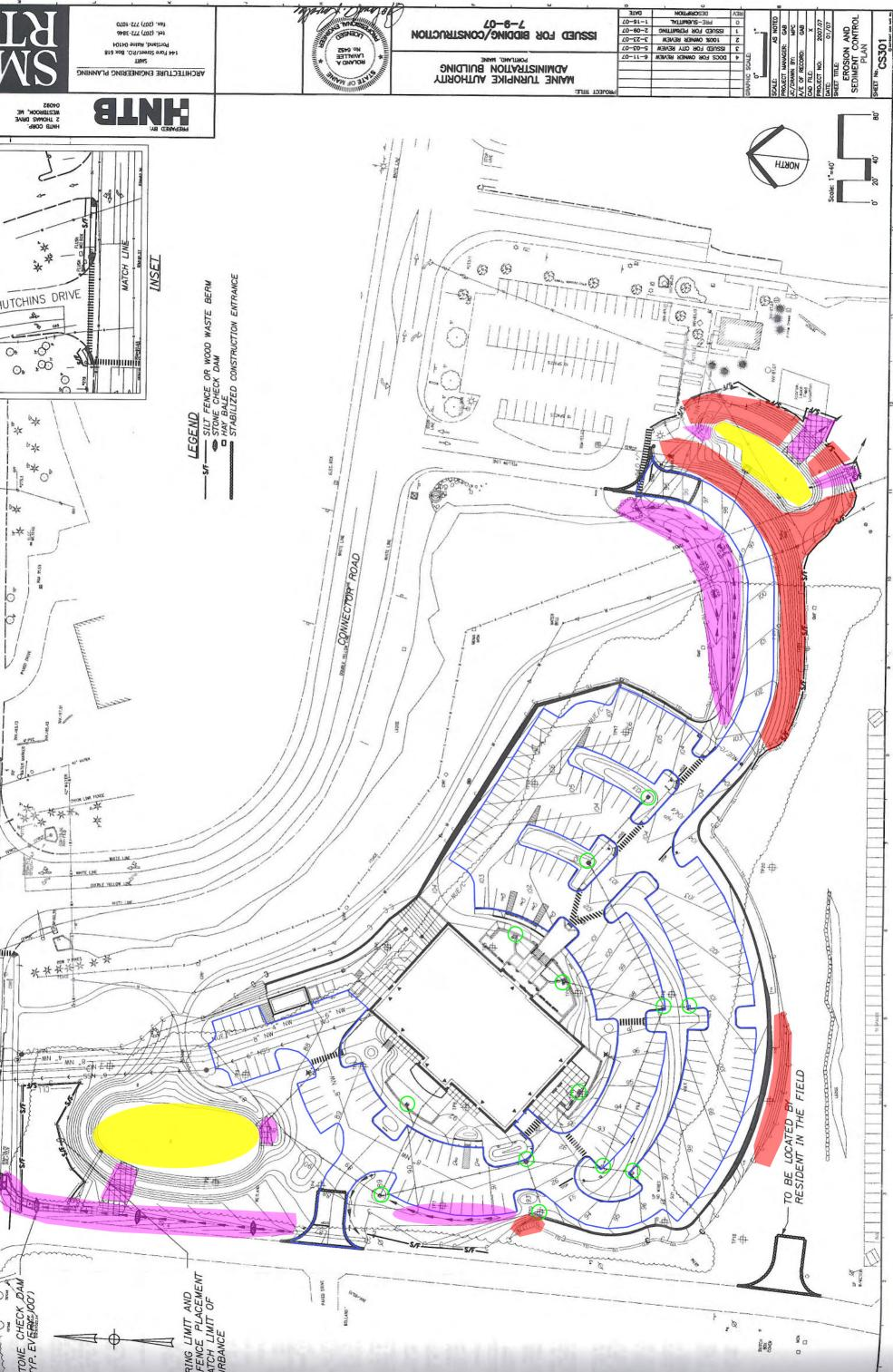
ATTACHMENT D

O&M SCHEDULE MTA ADMINISTRATION BUILDING

POST-CONSTRUCTION PERMIT REQUIREMENTS AND INSPECTION/MAINTENANCE SCHEDULE FOR NEWLY INSTALLED BMPs Maine Turnpike Authority Kittery to Augusta, Maine

INS

					Kittery to Augusta, Maine										
INSPECTIONS F	FOR CALEN	NDAR YEAR:				Ę	bector's Initials	water nent	ing as 1? lo)	' up ance as a	this on? (o)	Date Maintenance Completed with Inspector's Initials (MM/DD/YYYY by ABC)	lp ance	ted by When? Date)	י was rwork arded to s onmental ces ? DD/YYYY)
PROJECT DESCRIPTION/ APPLICABLE PERMIT NUMBER	TOWN/	PERMANENT STORMWATER R MANAGEMENT FACILITIES	MAINTENANCE REQUIREMENTS	FREQUENCY	FOLLOW UP ACTIONS FOR MAINTENANCE REQUIREMENTS	Date of Inspection	Inspecto	ls Stormwater Management Facility	functioning as intended? (Yes or No)	ls follow up maintenance required as a	result of inspectio (Yes or N	Date Mai Complet Inspecto Initials (MM/DD/ ABC)	Follow-u Maintená	Conducted by whom & Whe (Initials/Date)	When was paperwork forwarded to MTA's Environmental Services? (MM/DD/YYYY)
Administration	Dortland			Appuolly	Underdrain Soil Filter (USF) >>>	>		Congress	Skyway	Congress	Skyway				
Building	Portland Exit 46	Stormwater Filters (Underdrained Soil	(1) Inspect and clean filters and forebay	Annually	Remove and properly dispose of sand, sediment, debris and floatable materials. After annual cleaning of filter, USF must drain within 24 hours following a rain event.										
		filters = USF)	(2) Inspect entire feature for debris or clogging	Following significant rain	Remove and properly dispose of sand, sediment, debris and floatable materials.	January February									
				event	If water ponds for more than 72 hours, rework or replace top several inches of filter to reestablish filtration quality of soil to meet original construction specs.	March									
						April May									
						June									
						July									
						August September									
						October									
						November December									
			(3) Mow grass vegetation, including	Semi-annually	Wetland grass in filter bed should be mowed no more than 2x/season to maintain height	First date:									
			wetland grasses, in filter bed and along detention area side slopes	(maximum)	less than 12 inches. Harvesting and pruning excessive growth, including weeding to control unwanted or	Second date:									
		Catch Basins	(4) Inspect and clean catch basins	Annually	invasive plant species, will be performed on a periodic basis, if required Remove and properly dispose of sand, sediment, debris and floatable materials.										
		Open pipes and	(5) Inspect drainage structures and other	As part of	Remove and properly dispose of sand, sediment, debris, etc.	January									
		ditches	BMPs, including closed drainage systems	routine maintenance	NOTE: Accumulated sediment and debris shall be removed and disposed well before	February									
		(e.g., stormwater	and open channels/ditches for debris	(MONTHLY)	accumulation adversely impacts the performance of the drainage system and stormwater	March April									
		conveyance)	erosion and accumulated sediments		filters.	May									
		· · · · · · · · · · · · · · · · · · ·			Immediately repair any element(s) of the drainage system or stormwater feature that has been damaged, eroded or otherwise not functioning as intended.	June July									
					been damaged, eroded of otherwise not functioning as interded.	August									
						September									
						October November									
			(6) Inspect slopes and embankments for	As part of		December									
		Slopes and	(6) Inspect slopes and embankments for erosion and accumulated sediments	or As part of routine maintenance (MONTHLY)	Immediately repair any element(s) of the drainage system or stormwater feature that has been damaged, eroded or otherwise not functioning as intended	January February									
		embankments			Sediment removal, earth repair and/or reseeding shall be performed immediately upon	March									
					identification of issue and the site restored to a stable condition.	April May									
						June									
						July									
						August September									
						October									
						November December									
		Pavement areas	(7) Inspect paved areas for debris and	MONTHLY	Remove surface litter from the site, including all swales, ditches, stormwater filters and other areas subject to rainfall/runoff.	January									
			sediments			February March									
						April									
						May June									
						July									
						August September									
						October	1								
						November December									
			(8) Sweep or vacuum any significant	Annually in	Remove and properly dispose of sand, sediment, debris and floatable materials.	December						1			
			debris or accumulated sediment	Springtime	Take appropriate corrective actions to maintain the system is good working as differ	lanuar :									
		All areas	(9) Inspect site conditions and monitor for erosion and accumulated sediments	routine	Take appropriate corrective actions to maintain the system in good working condition, where/when a problem is noted.	January February									
				maintenance (MONTHLY)		March	I								
						April May									
						June	1								
						July August									
						September									
						October November	ļ								
						December									
				*			-	-		-					-





ATTACHMENT E

DEP LETTER (dated June 2009)



June 30, 2009

John Branscom Environmental Services Coordinator Maine Turnpike Authority 2360 Congress Street Portland, Maine 04102-1908

Dear John,

The Department has reviewed the Maine Turnpike Authority's ("MTA") Permit year ("PY") five annual report. Your General Permit number is MER043001. I have reviewed all the Minimum Control Measures ("MCMs"), my comments on MTA's annual report are as follows. DEP finds that MTA has met and in some cases exceeded the MS4 permit requirements.

Note: In the future please submit your annual reports in electronic format only to reduce the amount of paper used.

Minimum Measure	Status
1 - Education & Outreach	Exceeds
2 - Public Participation	Exceeds/Meets
3 - Illicit Discharge Detection & Elimination	Meets
4 - Construction Site Runoff Control	Meets
5 - Post-Construction Runoff Control	Meets
6 - Pollution Prevention/Good Housekeeping	Meets

Minimum Control Measure 1. Education & Outreach

- BMP 1a., b. Stormwater Pollution Reduction Training: MTA continues to do an excellent job implementing this BMP. I appreciate MTA's supporting data for this BMP in Appendix B. MTA continues to do an excellent job ensuring that construction site operators are properly qualified to perform such duties and have the authority to identify and correct deficiencies.
- 1c. Collaboration: MTA has been a good partner with other regulated MS4s and has been an active participant in various meetings to improve efficiencies in Maine's MS4 stormwater program.

Minimum Control Measure 2. Public Participation/Involvement

2.1 Public Notice. MTA Complied with Maine Freedom of Access Act ("FOAA").

2.2 Public involvement activities. MTA also participated in many regional, State, and specific watershed meetings and workshops.

Minimum Control Measure 3. Illicit Discharge Detection & Elimination

BMP 3a. Mapping/Prioritization: MTA has done a good job developing and implementing this BMP.

BMP 3b. Dry Weather Inspections: This is a key BMP for the success of this MCM; your report supplies an excellent data sheet but no data as to inspections conducted. Am I missing something? How many dry weather inspections did MTA conduct during PY five?

I believe that MTA has developed and implemented a good employee training program and is well prepared to deal with spills, and has also developed a procedure for reporting illicit non-stormwater discharges to DEP. The structure for this MCM appears strong, but your annual report needs to contain the number and types (outfall, catch basin) of inspections.

Minimum Control Measure 4. Construction Site Runoff Control

MTA has done a good job applying appropriate engineering design and building practices for its construction projects. MTA did an excellent job providing data associated with this MCM in its annual report, Appendix F. I was pleased to learn of the training updates to raise awareness of the additional regulatory obligations associated with the Memorandum of Agreement ("MOA").

Minimum Control Measure 5. Post Construction Site Runoff Control

MTA has a good job complying with this MCM and providing supporting data in its annual report.

Minimum Control Measure 6. Pollution Prevention/Good Housekeeping

BMP 6b. Training: MTA has done an excellent job developing and implementing its training programs.

Page 3

BMP 6c. Street Sweeping: This should be listed as a BMP specifically under MCM 6. I did see in Appendix F that MTA implemented a sweeping program for its paved surfaces-well done.

BMP 6d Catch Basin Cleaning: MTA inspects 100% of its catch basins and cleans approximately 50% of its basins annually. This is a great opportunity to collect data on what's in these structures other than sediment such as oil, trash, etc. Is your catch basin cleaning prioritized or just done as needed?

Conclusion

MTA has substantially complied with the first five year permit cycle of Maine's MS4 General Permit. I appreciate your involvement and commitment to Maine's municipal stormwater program. I hope to see MTA build on its successes in subsequent permit years/permit cycles.

Maine's municipal stormwater program will continue to evolve to meet the challenges of reducing or eliminating polluted stormwater runoff and restoring water quality to impaired waters and preventing surface waters from becoming impaired. I look forward to the MTA's future involvement with the Interlocal Group to foster collaborative efforts to address the upcoming stormwater runoff challenges.

MTA has developed a good five year plan to comply with the State's 2008 MS4 General Permit, and has a well coordinated team approach for the implementation of its stormwater Plan. No successful MS4 stormwater program in the State can be fully administered by only one person.

I have asked a few questions during my review of your PY five annual report. You may address these questions in your PY one report in September. If you have any questions do not hesitate to call me.

Sincerely,

ail A. Pall

David Ladd Municipal and Industrial Stormwater Coordinator Maine DEP 17 State House Station Augusta, ME 04333-0017 (207) 287-5404 FAX: (207) 287-7826 MAILTO:david.ladd@maine.gov Think Blue Clean Water Starts With You! Cc: File MER043001